

India Meteorological Department (Ministry of Earth Sciences)

NATIONAL BULLETIN NO. 26 (BOB/06/2024)

TIME OF ISSUE: 2100 HOURS IST

DATED: 25.10.2024

FROM: INDIA METEOROLOGICAL DEPARTMENT (FAX NO. 24643965/24699216/24623220)

TO: CONTROL ROOM, NDM, MINISTRY OF HOME AFFAIRS (FAX.NO. 23093750) CONTROL ROOM NDMA (FAX.NO. 26701729) **CABINET SECRETARIAT (FAX.NO.23012284, 23018638)** PS TO HON'BLE MINISTER FOR S & T AND EARTH SCIENCES (FAX NO.23316745) SECRETARY, MOES (FAX NO. 24629777) H.Q. (INTEGRATED DEFENCE STAFF AND CDS) (FAX NO. 23005137/23005147) DIRECTOR GENERAL, DOORDARSHAN (23385843) **DIRECTOR GENERAL, AIR (23421105, 23421219) PIB MOES (FAX NO. 23389042)** UNI (FAX NO. 23355841) D.G. NATIONAL DISASTER RESPONSE FORCE (NDRF) (FAX NO. 26105912, 2436 3260) DIRECTOR, PUNCTUALITY, INDIAN RAILWAYS (FAX NO. 23388503) CHIEF SECRETARY, ODISHA (FAX NO. 0674-2536660) CHIEF SECRETARY, WEST BENGAL (FAX NO. 033-22144328) CHIEF SECRETARY, ANDAMAN & NICOBAR ISLANDS (FAX NO. 03192-232656) CHIEF SECRETARY, ANDHRA PRADESH (FAX NO. 0863-2441029) CHIEF SECRETARY, TAMIL NADU (FAX NO. 044-25672304) CHIEF SECRETARY, PUDUCHERRY (FAX NO. 0413-2334145) CHIEF SECRETARY, JHARKHAND (FAX NO. 0651-2400240) CHIEF SECRETARY, BIHAR (FAX NO. 0612-2205800)

Subject: Deep Depression (remnant of severe cyclonic storm "DANA") over north Odisha

The deep depression (remnant of severe cyclonic storm "DANA") over north coastal Odisha moved westwards with a speed of 7 kmph during past 6 hours and lay centred near latitude 21.4°N and longitude 86.2°E at 1730 hrs IST of today, the 25th October over north Odisha about 50 km northwest of Bhadrak and 70 km east-southeast of Keonjhar.

It is likely to move nearly westwards across north Odisha and weaken gradually into a depression during next 12 hours.

The system is under continuous surveillance of the doppler weather radar at Paradip.

Warnings:

(i) Rainfall Warning:

- Light to moderate rainfall at most places with heavy to very heavy rainfall at isolated places is very likely over Mayurbhanj, Keonjhar, Balasore and Bhadrak districts of Odisha on 25th October.
- Light to moderate rainfall at most places with heavy to very heavy rainfall at isolated places over coastal districts of West Bengal on 25th October.

Light to moderate rainfall at many places with heavy rainfall at isolated places is likely over south Jharkhand on 25th October.

(ii) Wind Warning:

Northwest Bay of Bengal: Squally wind speed reaching 30-40 gusting to 50 kmph is likely to prevail on 25th October 2024.

Northwest Bay of Bengal and along & off Odisha-West Bengal coasts and adjoining interior districts: Squally wind speed reaching 40-50 kmph gusting to 60 kmph would prevail over Balasore, Mayurbhanj, Keonjhar, Bhadrak, Kendrapara districts of Odisha and East Medinipur and Jhargram districts of West Bengal on 25th October.

South Jharkhand: Squally wind speed reaching 30-40 kmph gusting to 60 kmph is very likely to prevail on 25th October.

(iii) Sea Condition:

Northwest Bay of Bengal and along & off Odisha-west Bengal coasts: Sea condition is likely to be Rough on 25th October and improve gradually thereafter.

(v) Fishermen Warning:

Fishermen are advised not to venture into Northwest Bay of Bengal and along & off Odisha and West Bengal coasts on 25th October.

- Impact Expected over districts of Odisha (Balasore, Bhadrak, Mayurbhanj, Keonjhar, Dhenkanal, Kendrapara, Cuttack and Jajpur) and West Bengal (South 24-Parganas, East & West Medinipur and Jhargram) on 25th October
- > Damage to thatched houses/ huts. Unattached metal sheets may fly.
- Breaking of tree branches and uprooting of trees.
- > Partial damage to power and communication lines.
- > Damage to Kutcha and some damage to Pucca roads. Flooding of escape routes.
- Damage to vulnerable structure.
- Damage to standing crops including banana, papaya, horticultural and vegetable crops due to inundation and wind.
- Localized Flooding of roads, water logging in low lying areas and closure of underpasses mainly in urban areas of the above region.
- > Occasional reduction in visibility due to heavy rainfall.
- Disruption of traffic in major cities and roadways due to water logging in roads and poor visibility due to heavy rain leading to increased travel time and incidents
- > Localized Landslides/Mudslides/landslips/mud slips/land sinks/mud sinks.
- > Likely disruption of marine and inland water transportation like small boats and trawlers.
- It may lead to riverine flooding in some river catchments (for riverine flooding please visit Webpage of Central Water Commission)
- Action Suggested for districts of Odisha (Balasore, Bhadrak, Mayurbhanj, Keonjhar, Dhenkanal, Kendrapara, Cuttack and Jajpur) and West Bengal (South 24-Parganas, East & West Medinipur and Jhargram) on 25th October
- Fishermen are advised not to venture into Northwest Bay of Bengal and along & off Odisha and West Bengal coasts on 25th October.
- Movement in motor boats unsafe
- > People in affected areas to remain indoors.
- > Judicious regulation of Port and maritime activities including shipping.

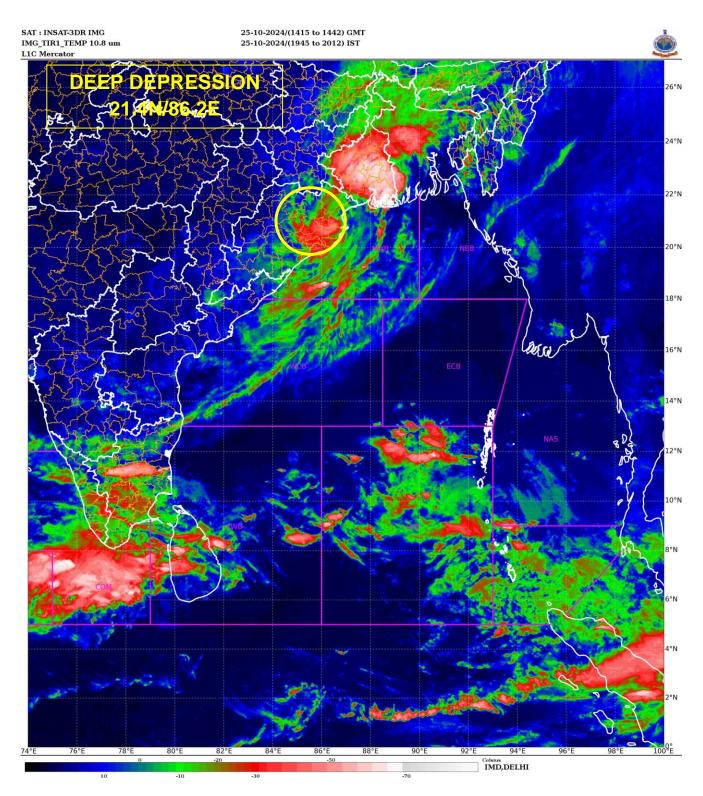
- > Judicious regulation of tourism activities in coastal areas.
- > Judicious regulation of surface transports including railways and roadways.
- > Check for traffic congestion on your route before leaving for your destination.
- > Follow any traffic advisories that are issued in this regard.
- > Avoid going to areas that face the water logging problems often.
- > Avoid staying in vulnerable structure.

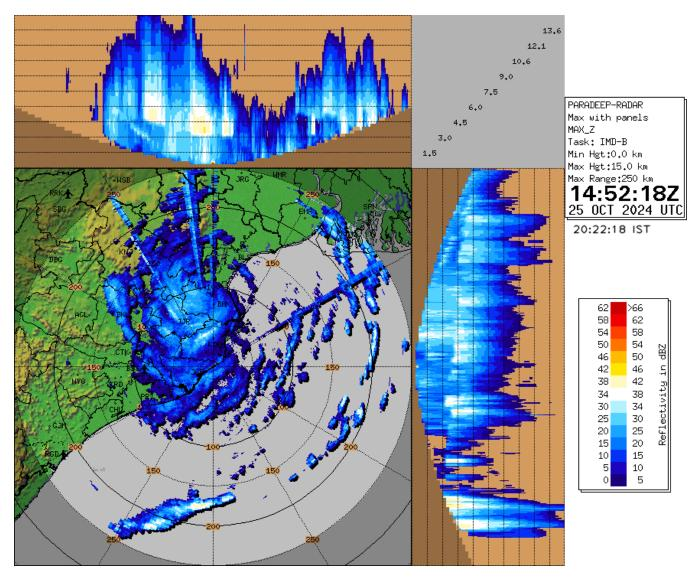
Next bulletin will be issued at 0230 hours IST of tomorrow, the 26th October, 2024.

(D. R. Pattanaik) Scientist-F, IMD, New Delhi

Copy to: ACWC Kolkata/ACWC Chennai/CWC Bhubaneswar/CWC Vishakhapatnam/Meteorological Centre Port Plair/MC Ranchi

SATELLITE IMAGERY

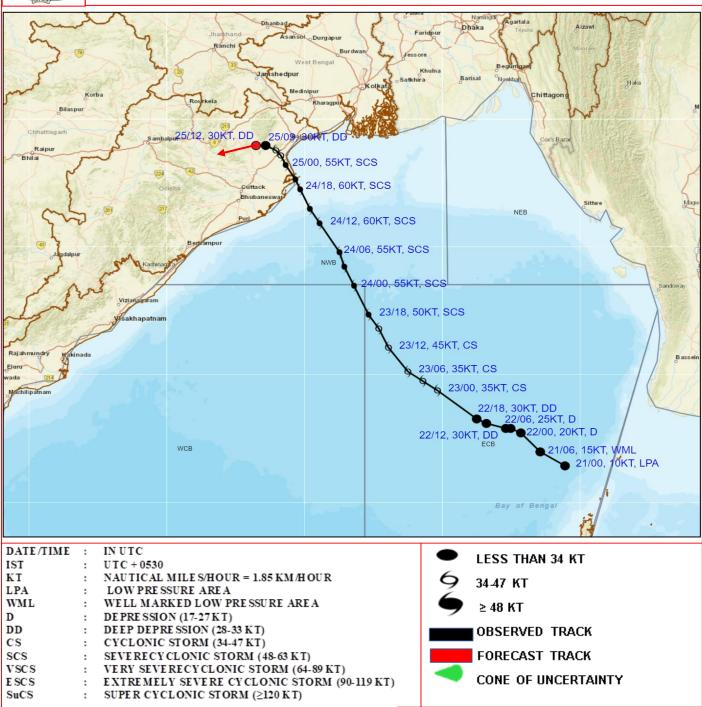


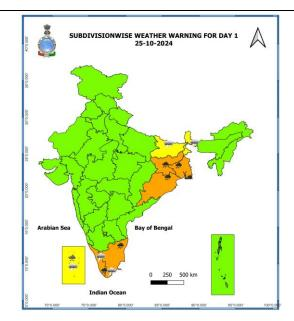


RADAR OBSERVATIONS (MAX_Z) OF DWR PARADIP



OBSERVED AND FORECAST TRACK OF DEEP DEPRESSION (REMNANT OF SEVERE CYCLONIC STORM 'DANA') OVER NORTH ODISHA BASED ON 1200 UTC (1730 Hrs. IST) OF 25th OCTOBER 2024





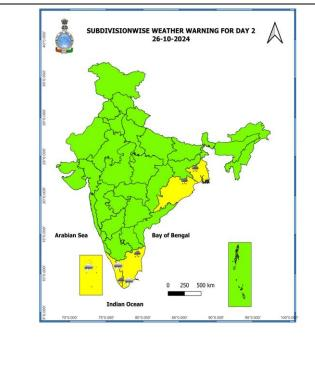


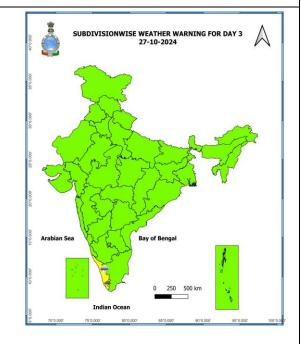
Warning (Take Action)

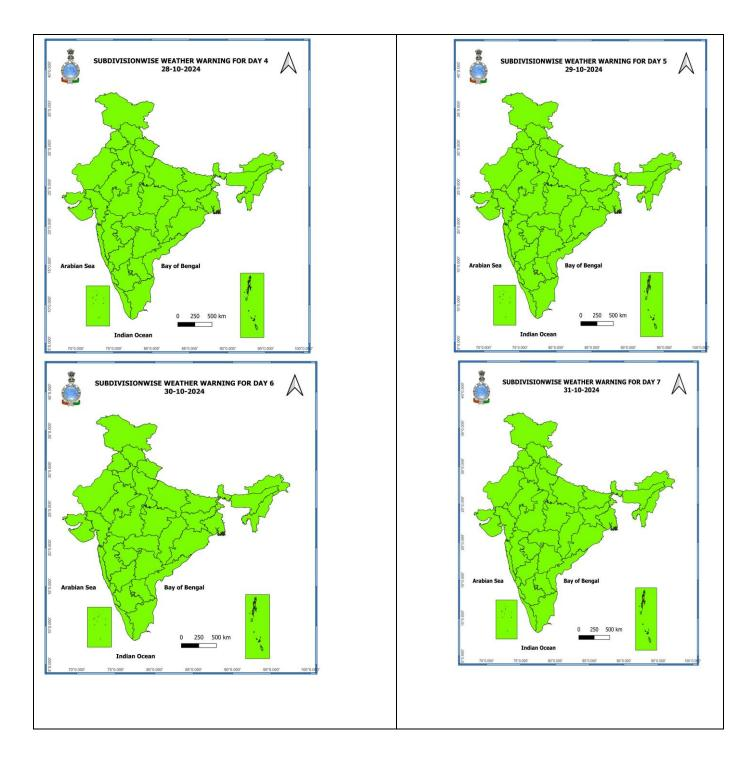
Probabilistic Forecast

Alert (Be Prepared To Take Action)

Terms	Probability of Occurrence (%)
Unlikely	< 25
Likely	25 - 50
Very Likely	50 - 75
Most Likely	> 75







- Action may be taken based on ORANGE AND RED COLOUR warnings.
- Vulnerable regions likely urban and hilly areas action may be initiated for heavy rainfall warning.
- As the lead period increases forecast accuracy decreases.

24 HOURS OUTLOOK FOR THE FLASH FLOOD RISK

24 hours Outlook for the Flash Flood Risk (FFR) till 1130 IST of 26-10-2024 :

Moderate flash flood risk likely over few watersheds & neighbourhoods of following Met Sub-divisions during next 24 hours.

Odisha - Baleshwar, Bhadrak, KendraparhaandMayurbhanjdistricts.GangeticWestBengal-Bankura,Eastmednipur, Haora, Hugli, Nadia, North 24Pragana, PashchimMedinipur, Puruliya andSouth24Parganasdistricts.

Surface runoff/ Inundation may occur at some fully saturated soils & low-lying areas over AoC as shown in map due to expected rainfall occurrence in next 24 hours.

