

#### NATIONAL BULLETIN NO. 1 (BOB/07/2024)

TIME OF ISSUE:1300 HOURS IST

DATED:25.11.2024

FROM: INDIA METEOROLOGICAL DEPARTMENT (FAX NO. 24643965/24699216/24623220)

TO: CONTROL ROOM, NDM, MINISTRY OF HOME AFFAIRS (FAX.NO. 23093750) CONTROL ROOM NDMA (FAX.NO. 26701729) CABINET SECRETARIAT (FAX.NO.23012284, 23018638) PS TO HON'BLE MINISTER FOR S & T AND EARTH SCIENCES (FAX NO.23316745) SECRETARY, MOES (FAX NO. 24629777) H.Q. (INTEGRATED DEFENCE STAFF AND CDS) (FAX NO. 23005137/23005147) **DIRECTOR GENERAL, DOORDARSHAN (23385843)** DIRECTOR GENERAL, AIR (23421105, 23421219) PIB MOES (FAX NO. 23389042) UNI (FAX NO. 23355841) D.G. NATIONAL DISASTER RESPONSE FORCE (NDRF) (FAX NO. 26105912, 2436 3260) DIRECTOR, PUNCTUALITY, INDIAN RAILWAYS (FAX NO. 23388503) CHIEF SECRETARY, ANDAMAN & NICOBAR ISLANDS (FAX NO. 03192-232656) CHIEF SECRETARY, TAMIL NADU (FAX NO. 044-25672304) CHIEF SECRETARY, ANDHRA PRADESH (FAX NO. 0863-2441029) CHIEF SECRETARY, PUDUCHERRY (FAX NO. 0413-2334145) CHIEF SECRETARY, ODISHA (FAX NO. 0674-2536660)

# **Sub:** Depression over central parts of South Bay of Bengal and adjoining East Equatorial Indian Ocean

Yesterday's well marked low pressure area over southeast Bay of Bengal and adjoining East Equatorial Indian Ocean moved west-northwestwards, intensified into a depression and lay centred at 0830 hours IST of today, the 25th November 2024 over central parts of south Bay of Bengal and adjoining East Equatorial Indian Ocean near latitude 5.0°N and longitude 85.3°E, about 600 km southeast of Trincomalee, 880 km southeast of Nagappattinam, 980 km southeast of Puducherry and 1050 km south-southeast of Chennai.

It is likely to move northwestwards and intensify into a deep depression during next 24 hours. Thereafter, it is likely to continue to move northwestwards towards Tamil Nadu-Sri Lanka coasts during subsequent 2 days.

Date/ Time(IST)	Position (Lat. <sup>0</sup> N/ long. <sup>0</sup> E)	Maximum sustained surface wind speed (Kmph)	Category of cyclonic disturbance
25.11.24/0830	5.0/85.3	40-50 gusting to 60	Depression
25.11.24/1730	5.7/84.3	45-55 gusting to 65	Depression
26.11.24/0530	6.8/83.5	50-60 gusting to 70	Deep Depression
26.11.24/1730	7.9/82.8	50-60 gusting to 70	Deep Depression
27.11.24/0530	8.9/82.1	55-65 gusting to 75	Deep Depression
27.11.24/1730	9.8/81.5	55-65 gusting to 75	Deep Depression
28.11.24/0530	10.8/80.9	55-65 gusting to 75	Deep Depression

Forecast track and intensity are given in the following table:

### Warnings:

### (i) Rainfall Warning:

**Tamil Nadu & Puducherry:** Light to moderate rainfall at most places with heavy to very heavy rainfall at a few places is very likely over coastal Tamil Nadu & Puducherry on 25<sup>th</sup>, heavy to very heavy rainfall at a few places with extremely heavy rainfall at isolated places over Tamil Nadu & Puducherry on 26<sup>th</sup> & 27<sup>th</sup> and heavy rainfall at isolated places is likely on 28<sup>th</sup> November.

**South Coastal Andhra Pradesh:** Light to moderate rainfall at many places with heavy rainfall at isolated places is likely during 26<sup>th</sup> to 28<sup>th</sup> November.

### (ii) Wind warning:

- Squally wind speed reaching 40-50 kmph gusting to 60 kmph is very likely to prevail over southwest Bay of Bengal, adjoining southeast Bay of Bengal and along & off Sri Lanka coast on 25 November. Squally weather with wind speed reaching 35-45 kmph gusting to 55 kmph along & off Tamil Nadu - Puducherry coasts.
- Squally wind speed reaching 50-60 kmph gusting to 70 kmph is very likely to prevail over southwest Bay of Bengal and adjoining westcentral Bay of Bengal and along & off Tamil Nadu
  Puducherry and south Andhra Pradesh coasts on 26<sup>th</sup> and likely to increase becoming 55-65 kmph gusting to 75 kmph during 27<sup>th</sup> to 29<sup>th</sup> November over the same region.

### (iii) Sea condition:

- Rough to very Rough Sea condition is very likely to prevail over southwest Bay of Bengal, adjoining southeast Bay of Bengal and along & off Sri Lanka coast on 25 November.
- Rough to very Rough Sea condition is very likely to prevail over southwest Bay of Bengal, adjoining southeast Bay of Bengal and along & off Tamil Nadu – Puducherry coasts till 29<sup>th</sup> November and along & off south Andhra Pradesh coast during 26<sup>th</sup> to 29<sup>th</sup> November.

### (iv) Fisherman warning:

- Fishermen out at sea are advised to return to coasts today, the 25<sup>th</sup> November, 2024.
- Fishermen are advised not venture into
  - southeast Bay of Bengal & east Equatorial Indian Ocean on 25<sup>th</sup> November, 2024.
  - southwest Bay of Bengal and along & off Sri Lanka coast till 29<sup>th</sup> November, 2024.
  - Westcentral Bay of Bengal during 26-29th November 2024
  - and along & off Tamil Nadu Puducherry coasts till 29<sup>th</sup> November and along & off south Andhra Pradesh coast during 26<sup>th</sup> to 29<sup>th</sup> November 2024.

# (v) Impact Expected [over coastal areas of Tamil Nadu – Puducherry and south Andhra Pradesh]

- Localized Flooding of roads, water logging in low lying areas and closure of underpasses mainly in urban areas of the above region.
- Occasional reduction in visibility due to heavy rainfall.
- Disruption of traffic in major cities due to water logging in roads leading to increased travel time.
- Minor damage to kutcha roads.
- Damage to horticulture and standing crops in some areas due to inundation.

### (vi) Action Suggested

- Fishermen out at sea are advised to return to coasts today, the 25<sup>th</sup> November, 2024.
- Fishermen are advised not venture into
  - southeast Bay of Bengal & east Equatorial Indian Ocean on 25<sup>th</sup> November, 2024.
  - southwest Bay of Bengal and along & off Sri Lanka coast till 29<sup>th</sup> November, 2024.
  - Westcentral Bay of Bengal during 26-29th November 2024
  - and along & off Tamil Nadu Puducherry coasts till 29<sup>th</sup> November and along & off south Andhra Pradesh coast during 26<sup>th</sup> to 29<sup>th</sup> November 2024.
- Check for traffic congestion on your route before leaving for your destination.
- Follow any traffic advisories that are issued in this regard.
- Avoid going to areas that face the water logging problems often.
- Special care may be taken for fishing ponds and poultries over coastal areas.
- Avoid staying in vulnerable structure.


## (vii) Agromet advisories [over coastal areas of Tamil Nadu – Puducherry and Andhra Pradesh]

- Provide adequate drainage facilities for the removal of excess water from rice, cotton, sugarcane, turmeric and vegetable fields, coconut and banana orchards. Undertake propping in sugarcane. Provide mechanical support to banana plants to prevent lodging.
- Make arrangements to drain out excess water from the standing crop fields and fruit orchards in Kerala and Coastal Andhra Pradesh.
- Harvest the matured crops and keep it in safe place.
- Provide mechanical support to horticultural crops and staking to vegetables.

#### Next bulletin will be issued at 1430 hours IST of today, the 25<sup>th</sup> November, 2024.

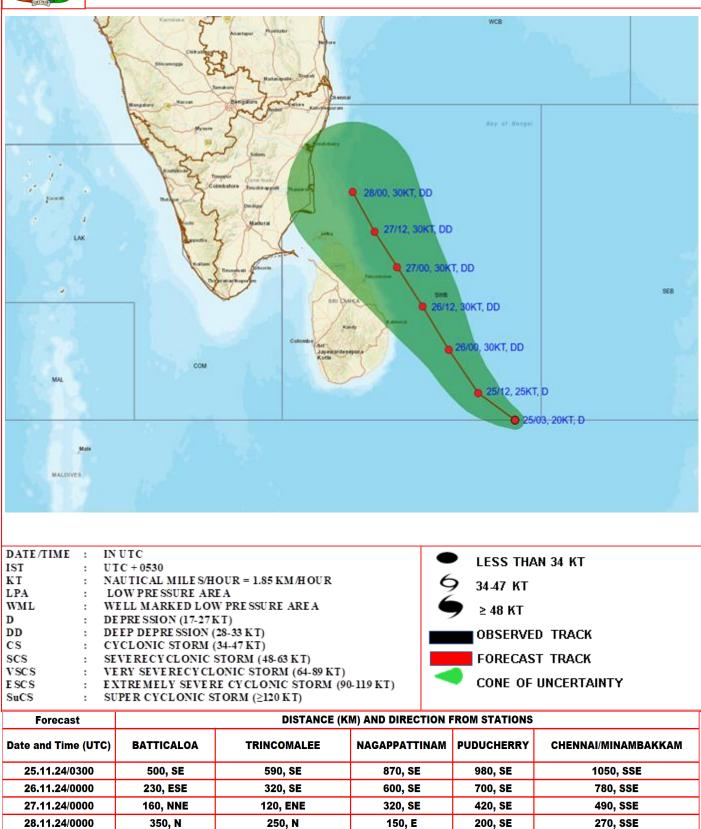
#### (Dr. Ananda Kumar Das) Scientist F, Cyclone Warning, New Delhi

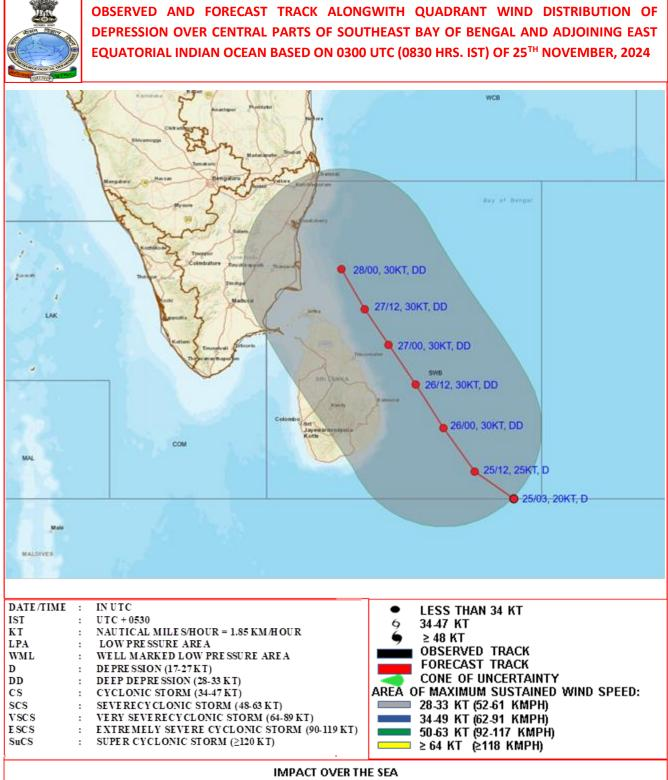
Copy to: ACWC Kolkata/ACWC Channai/CWC Bhubaneswar/MC, Amaravati/MC, Thiruvananthapuram/CWC, Vishakhapatnam





OBSERVED TRACK ALONG WITH CONE OF UNCERTAINITY OF DEPRESSION OVER CENTRAL PARTS OF SOUTHEAST BAY OF BENGAL AND ADJOINING EAST EQUATORIAL INDIAN OCEAN BASED ON 0300 UTC (0830 HRS. IST) OF 25<sup>TH</sup> NOVEMBER, 2024





IMPACT OVER THE SEA			
MSW (knot/kmph)	Impact	Action	
28-33 (52-61)	Very rough seas	Total suspension of fishing operations	
34-49 (62-91)	High to very high seas	Total suspension of fishing operations	
50-63 (92-117)	Very high seas	Total suspension of fishing operations	
≥ 64 (≥118)	Phenomenal	Total suspension of fishing operations	

### Weather Warning Graphics

