



National Weather Forecasting Centre India Meteorological Department Ministry of Earth Sciences

Thursday, November 21, 2024 Time of Issue: 2000 hours IST (NIGHT)

ALL INDIA WEATHER SUMMARY AND FORECAST BULLETIN Significant Weather Features:

Weather Systems:

- An upper air cyclonic circulation has formed over Equatorial Indian Ocean off Sumatra coast and adjoining South Andaman Sea in lower tropospheric level at 0830 hours IST of today, the 21st November, 2024. Under its influence, a low pressure area is likely to form over southeast Bay of Bengal around 23rd November. Thereafter, it is likely to move west-northwestwards and intensify into a depression over central parts of south Bay of Bengal during subsequent 2 days.
- A cyclonic circulation lies over Comorin area & neighbourhood in lower tropospheric levels.

Forecast & Warnings (upto 7 days):

- ✓ Light to moderate rainfall at a few places accompanied with isolated thunderstorm & lightning very likely over Lakshadweep on 21st, Tamil Nadu, Puducherry & Karaikal on 21st & 25th, and Kerala & Mahe on 25th November.
- ✓ Light to moderate rainfall at many places over Andaman & Nicobar Islands during the week; Light to moderate rainfall at isolated places over Assam & Meghalaya and Nagaland, Manipur, Mizoram & Tripura on 21st & 22nd November.
- ✓ Isolated **very heavy rainfall** very likely over south Tamil Nadu on 21st & 26th, Coastal Andhra Pradesh & Yanam on 26th & 27th November.
- ✓ Isolated **heavy rainfall** very likely over Nicobar during 21st 24th, Kerala & Mahe on 21st, 26th & 27th, south Tamil Nadu on 25th & 27th and Rayalaseema on 26th & 27th November.
- ✓ Isolated **Hailstorm** activity also very likely over Manipur on 21st and Meghalaya on 21st & 22nd November.
- ✓ **Dense fog conditions** very likely to prevail in isolated pockets of East Uttar Pradesh in late night of 21st /early morning of 22nd & Punjab, Haryana, Chandigarh during late night of 23rd to early morning of 24th and Himachal Pradesh during late night of 23rd to early morning of 26th November.
- ✓ Shallow to moderate fog conditions very likely to prevail in isolated pockets of East India during next 2 days.

ii. Temperature conditions and Forecast:

Temperature Conditions during past 24 hours till 0830 hours IST of today

No significant change in minimum temperature observed over most parts of the country during past 24 hours. Minimum temperatures are appreciably above normal (3°C to 5°C) at isolated places over Bihar and Nagaland, Manipur, Mizoram & Tripura; above normal (2°C to 3°C) at isolated places over East Uttar Pradesh, Gujarat state, Gangetic West Bengal and Kerala & Mahe. These are appreciably below normal (3°C to 5°C) at isolated places over East Rajasthan, Madhya Pradesh, Madhya Maharashtra, Chhattisgarh, Odisha, Telangana, Coastal Andhra Pradesh & Yanam and North Interior Karnataka; it is near normal over rest parts of the country. Today, the lowest minimum temperature of 8.1°C is reported at Ridge (Delhi) over the plains of the country.

Forecast of temperature:

No significant change in minimum temperatures over most parts of the country during next 5 days.

iii. Weather forecast over Delhi/NCR during 21st November to 24th November 2024

Past Weather:

There has been a slight fall in minimum temperatures over Delhi/NCR during past 24hr. The Maximum and Minimum temperature over Delhi is in the range of 24 to 27°C and 08 to 12°C respectively. The maximum temperature was near normal and the minimum temperature was below normal by 1 to 2°C most places over the region. Mainly shallow fog/smog condition with predominant surface wind from northwest direction with wind speed reaching 06 to 10 kmph prevailed during daytime and calm wind during night time on 20.11.2024. Shallow fog reported at Safdarjung airport during early morning today. Safdarjung airport recorded lowest visibility 600 m during 0700 hours to 0900 hours IST which improved thereafter becoming 700m at 0930 hours IST. Mainly smog condition with wind speed less than 08 kmph southwest direction prevailed over the region in the forenoon today.

Weather Forecast:

21.11.2024: Mainly clear sky. The predominant surface wind is likely to be west direction with wind speed upto 06-08 kmph till evening. It would decrease thereafter becoming less than 06 kmph from northwest direction during night. Smog/shallow fog is likely in the evening/night.

22.11.2024: Mainly clear sky. The predominant surface wind is likely to be from northwest direction with speed less than 06 kmph during morning hours. Smog/shallow to moderate fog is likely in the morning. The wind speed will increase thereafter becoming less than 10 kmph from west direction during afternoon. It will decrease thereafter becoming less than 06 kmph from northwest direction during evening and night. Smog/shallow fog is likely in the evening/night.

23.11.2024: Mainly clear sky. The predominant surface wind is likely to be from northwest direction with speed less than 06 kmph during morning hours. Smog/ shallow to moderate fog is likely in the morning. The wind speed will gradually increase becoming 08-10 kmph from west direction during afternoon. It will decrease thereafter becoming less than 06 kmph from northwest direction during evening and night. Smog/ shallow fog is likely in the evening/night.

24.11.2024: Mainly clear sky. The predominant surface wind is likely to be from northwest direction with wind speed less than 06 kmph during morning hours. Smog/shallow to moderate fog in the morning. The wind speed will increase thereafter becoming 08-10 kmph from northwest direction during afternoon. It will gradually decrease becoming less than 06 kmph from northwest directions during evening and night. Smog/ shallow fog is likely in the evening/night.



National Weather Forecasting Centre India Meteorological Department Ministry of Earth Sciences

Main Weather Observations:

- * Rainfall distribution (from 0830 hours IST to 1730 hours IST of today): at a few places over Tamil Nadu, Puducherry & Karaikal; at isolated places over Kerala & Mahe, Andaman & Nicobar Islands and Nagaland, Manipur, Mizoram & Tripura.
- * Heavy rainfall recorded (from 0830 hours IST to 1730 hours IST of today): Nil.
- ❖ Significant amount of rainfall (from 0830 hours IST to 1730 hours IST of today) (in cm): Tamil Nadu, Puducherry & Karaikal: Pamban-3, Tondi-1; Nagaland, Manipur, Mizoram & Tripura: Imphal_Tulihar-1.
- Fog conditions observed (at 1730 hours IST of today): Nil.
- **❖ Visibility reported** (at 1730 hours IST of today) (≤ 500metres) (in m): Nil.
- ❖ Minimum Temperature Departures (as on 21-11-2024): Minimum temperatures are appreciably above normal (3.1°C to 5.0°C) at isolated places over Bihar and Nagaland, Manipur, Mizoram & Tripura; above normal (2°C to 3°C) at isolated places over East Uttar Pradesh, Gujarat state, Gangetic West Bengal and Kerala & Mahe. These are appreciably below normal (-5.0°C to -3.1°C) at isolated places over East Rajasthan, Madhya Pradesh, Madhya Maharashtra, Chhattisgarh, Odisha, Telangana, Coastal Andhra Pradesh & Yanam and North Interior Karnataka; below normal (-1.6°C to -3°C) at a few places over Delhi; at isolated places over West Rajasthan, Himachal Pradesh, Marathwada, Vidarbha and Tamil Nadu, Puducherry & Karaikal and near normal over rest parts of the country. Today, the lowest minimum temperature of 8.1°C is reported at Ridge (Delhi) over the plains of the country. (Fig.4)
- **★ Maximum Temperature Departures (as on 21-11-2024):** Maximum temperatures are **appreciably above normal (3.1°C to 5.0°C)** at isolated places over Himachal Pradesh; **above normal (1.6°C to 3.0°C)** at isolated places over Jammu-Kashmir-Ladakh-Gilgit-Baltistan-Muzaffarabad, Assam & Meghalaya, Arunachal Pradesh, Nagaland, Manipur, Mizoram & Tripura. These are **appreciably below normal (-3.1°C to -5.0°C)** at isolated places over East Rajasthan, Tamil Nadu, Puducherry & Karaikal; **below normal (-1.6°C to -3.0°C)** at many places East Uttar Pradesh, East Madhya Pradesh, at a few places over Gujarat Region, at isolated places over Madhya Maharashtra, Haryana-Chandigarh-Delhi, Odisha, Telangana, Vidarbha, Bihar, Kerala & Mahe, Chhattisgarh, Saurashtra & Kutch. Today, **the highest maximum temperature** of **36.4°C** was reported at **Karwar (Coastal Karnataka)** over the country. **(Fig. 2)**





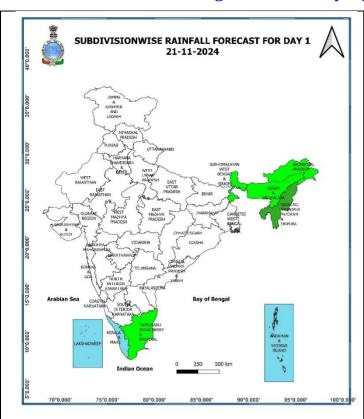
Meteorological Analysis (Based on 1730 hours IST)

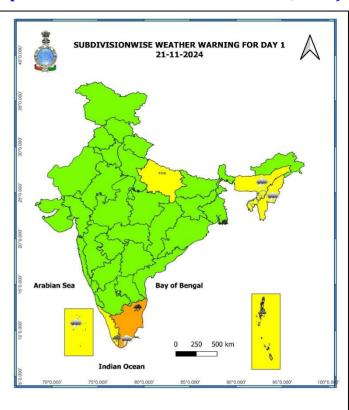
- ❖ The cyclonic circulation over Comorin area & neighbourhood at 0.9 km above mean sea level persists.
- ❖ The cyclonic circulation over central Pakistan & neighbourhood at 1.5 km above mean sea level persists.
- ❖ The cyclonic circulation over east Bangladesh & neighbourhood extending upto 1.5 km above mean sea level persists.
- ❖ **Jet Stream Winds** of the order upto 110 knots at 12.6 km above mean sea level are prevailing over Northwest India.
- ❖ An **upper air cyclonic circulation** over Equatorial Indian Ocean off Sumatra coast and adjoining South Andaman Sea in lower tropospheric level persists. Under its influence, a **low pressure area** is likely to form over southeast Bay of Bengal around 23rd November. Thereafter, it is likely to move west-northwestwards and intensify into a **depression** over central parts of south Bay of Bengal during subsequent 2 days.





Weather Forecast & Warnings for next 7 days (Upto 0830 hours IST of 28th November, 2024)

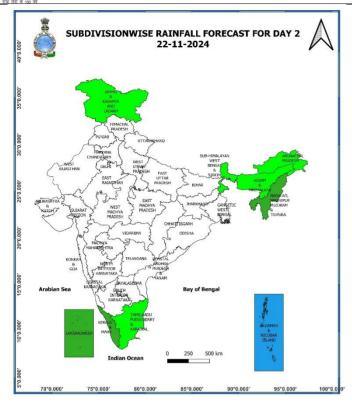


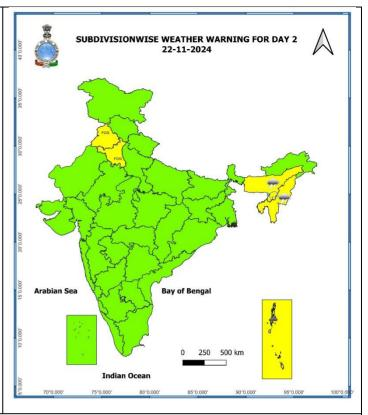


21 November (Day 1):

- ♣ Heavy to very Heavy rainfall (≥ 12 cm) very likely at isolated places over south Tamil Nadu; Heavy rainfall (≥ 7 cm) at isolated places over Nicobar Islands and south Kerala.
- ❖ **Dense fog** very likely in isolated pockets of East Uttar Pradesh in night/morning hours.
- ❖ Thunderstorm accompanied with hailstorm very likely at isolated places over Meghalaya and Manipur; with lightning at isolated places over Tamil Nadu, Puducherry & Karaikal and Lakshadweep.
- ❖ Squally weather with wind speed 35 kmph to 45 kmph gusting to 55 kmph is likely to prevailing along and off south Kerala coast and Lakshadweep area, Comorin area and gulf of Mannar, over southern parts of southeast Bay of Bengal and adjoining south Andaman sea. Fishermen are advised not to venture into these areas.

National Weather Forecasting Centre India Meteorological Department Ministry of Earth Sciences



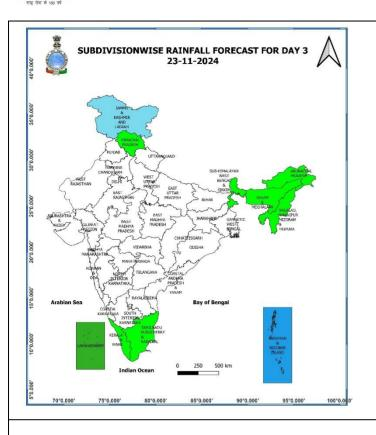


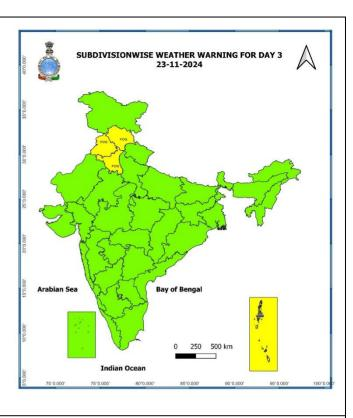
22 November (Day 2):

- **❖ Heavy rainfall (≥ 7 cm)** very likely at isolated places over Nicobar Islands.
- ❖ **Dense fog** very likely in isolated pockets of Punjab and Haryana-Chandigarh in night/morning hours.
- ❖ Thunderstorm accompanied with hailstorm very likely at isolated places over Meghalaya; with lightning at isolated places over Nagaland, Manipur, Mizoram & Tripura.
- ❖ Squally weather with wind speed 35 kmph to 45 kmph gusting to 55 kmph is likely to prevailing over southern parts of southeast Bay of Bengal, south Andaman sea. Fishermen are advised not to venture into these areas.



National Weather Forecasting Centre India Meteorological Department Ministry of Earth Sciences



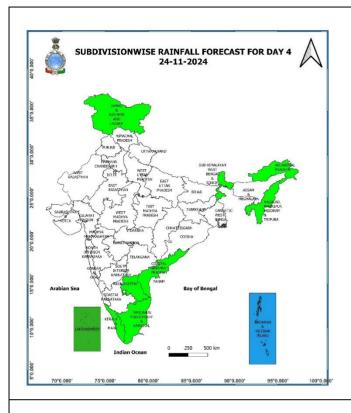


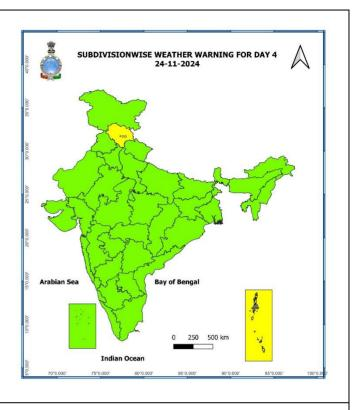
23 November (Day 3):

- **❖ Heavy rainfall (≥ 7 cm)** very likely at isolated places over Nicobar Islands.
- ❖ **Dense fog** very likely in isolated pockets of Himachal Pradesh, Punjab and Haryana-Chandigarh in night/morning hours.
- ❖ Squally weather with wind speed 35 kmph to 45 kmph gusting to 55 kmph is likely to prevailing over southern parts of southeast Bay of Bengal, Andaman sea. Fishermen are advised not to venture into these areas.







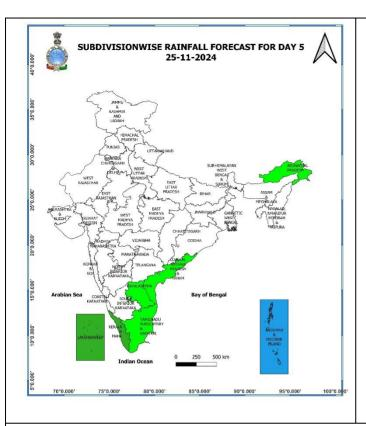


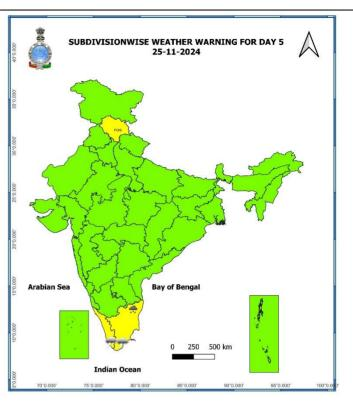
24 November (Day 4):

- ❖ Heavy rainfall (≥ 7 cm) likely at isolated places over Nicobar Islands.
- ❖ **Dense fog** likely in isolated pockets of Himachal Pradesh in night/morning hours.
- ❖ Squally weather with wind speed 35 kmph to 45 kmph gusting to 55 kmph is likely to prevailing over most parts of southeast Bay of Bengal and adjoining parts of southwest Bay of Bengal, Andaman sea. Squally weather with wind speed 45 kmph to 55 kmph gusting to 65 kmph is likely to prevailing over many parts of southeast Bay of Bengal & adjoining parts of southwest Bay of Bengal. Fishermen are advised not to venture into these areas.







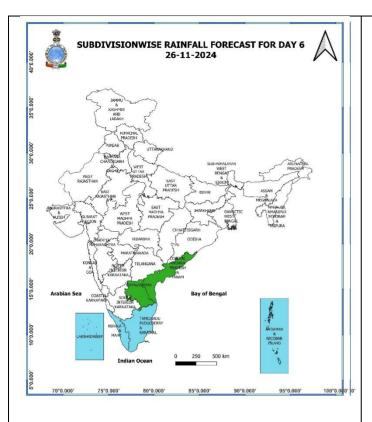


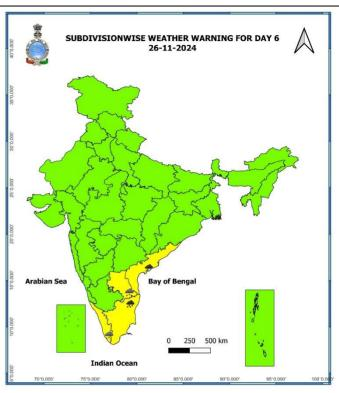
25 November (Day 5):

- **♦ Heavy rainfall (≥ 7 cm)** likely at isolated places over Tamil Nadu, Puducherry & Karaikal.
- ❖ **Dense fog** likely in isolated pockets of Himachal Pradesh in night/morning hours.
- **Thunderstorm accompanied with lightning** likely at isolated places over Tamil Nadu, Puducherry & Karaikal and Kerala & Mahe.
- ❖ Squally weather with wind speed 35 kmph to 45 kmph gusting to 55 kmph is likely to prevailing over gulf of Mannar and adjoining Comorin area, over most parts of southwest Bay of Bengal and adjoining parts of southeast Bay of Bengal, Andaman Sea. Squally weather with wind speed 45 kmph to 55 kmph gusting to 65 kmph is likely to prevailing over many parts of southwest Bay of Bengal & adjoining parts of southeast Bay of Bengal. Fishermen are advised not to venture into these areas.







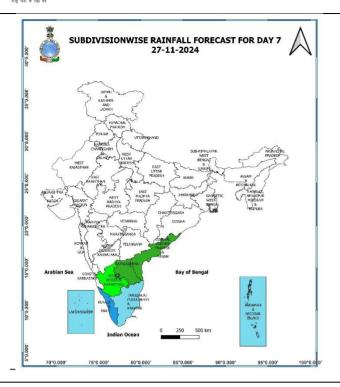


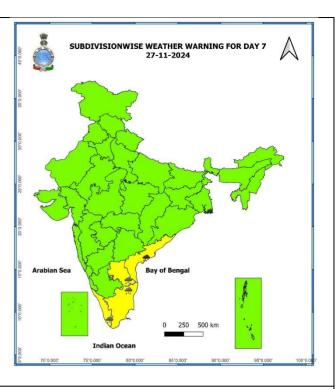
26 November (Day 6):

❖ Heavy to very Heavy rainfall (≥ 12 cm) likely at isolated places over Tamil Nadu, Puducherry & Karaikal and Coastal Andhra Pradesh; Heavy rainfall (≥ 7 cm) likely at isolated places over Kerala & Mahe and Rayalaseema.



National Weather Forecasting Centre India Meteorological Department Ministry of Earth Sciences





27 November (Day 7):

❖ Heavy to very Heavy rainfall (≥ 12 cm) likely at isolated places over Coastal Andhra Pradesh & Yanam; Heavy rainfall (≥ 7 cm) likely at isolated places over Tamil Nadu, Puducherry & Karaikal, Rayalaseema and Kerala & Mahe.

Weather Outlook for subsequent 3 days (During 28th November - 30th November, 2024)

- ❖ Isolated to Scattered light rainfall likely over some parts of western Himalayan region and south peninsular India.
- ❖ Mainly dry weather will prevail over rest parts of country.
- Action may be taken based on ORANGE AND RED COLOUR warnings.
- Vulnerable regions likely urban and hilly areas action may be initiated for heavy rainfall warning.
- As the lead period increases forecast accuracy decreases.





National Weather Forecasting Centre India Meteorological Department Ministry of Earth Sciences

Impact & Action Suggested due to very heavy rainfall over Tamil Nadu, Puducherry & Karaikal, Coastal Andhra Pradesh & Yanam on 21st & 26th; Coastal Andhra Pradesh & Yanam on 26th & 27th November, 2024.

A. Impact Expected

- ❖ Localized Flooding of roads, water logging in low lying areas and closure of underpasses mainly in urban areas of the above region.
- ❖ Occasional reduction in visibility due to heavy rainfall.
- Disruption of traffic in major cities due to water logging in roads leading to increased travel time.
- Minor damage to kutcha roads.
- Possibilities of damage to vulnerable structure.
- ❖ Localized Landslides/Mudslides
- ❖ Damage to horticulture and standing crops in some areas due to inundation.
- ❖ It may lead to riverine flooding in some river catchments (for riverine flooding please visit Web page of CWC).

B. Action Suggested

- ❖ Check for traffic congestion on your route before leaving for your destination.
- ❖ Follow any traffic advisories that are issued in this regard.
- ❖ Avoid going to areas that face the water logging problems often.
- ❖ Avoid staying in vulnerable structure.

Impact expected due to dense/very dense fog in the late night/morning hours over parts of Northwest India during next 4-5 days.

Transport and Aviation:

- May affect some airports, highways and railway routes in the areas of met-sub-division.
- Difficult driving conditions with slower journey times.
- Unless taken precautionary measures, it may lead to some road traffic collisions.

❖ Power Sector:

• Chances of Tripping of Power lines in the very dense fog routes.

❖ Human Health:

- Lung related health impacts: Dense fog contains particulate matter and other pollutants and in case exposed it gets lodged in the lungs, clogging them and decreasing their functional capacity which increases episodes of wheezing, coughing and shortness of breath.
- Impact on people having asthma bronchitis: Long time exposure to dense fog may cause respiratory problem for people having asthma bronchitis and other lung related health problems.
- Eye Irritation: Dense fog contains pollutions of various types and these Pollutants in the air if exposed may tend to irritate the membranes of the eye causing various infections leading to redness or swelling of the eye.

Action suggested:

- **Transport and Aviation:**
 - Be careful while driving or outing through any transport.
 - Use fog lights during driving.
 - Be in touch with airlines, railways and state transport for schedule of your journey.
- ❖ Power Sector:
 - To keep ready Maintenance Team
 - Human Health: To avoid outing until unless emergency and to cover the face.





National Weather Forecasting Centre India Meteorological Department Ministry of Earth Sciences

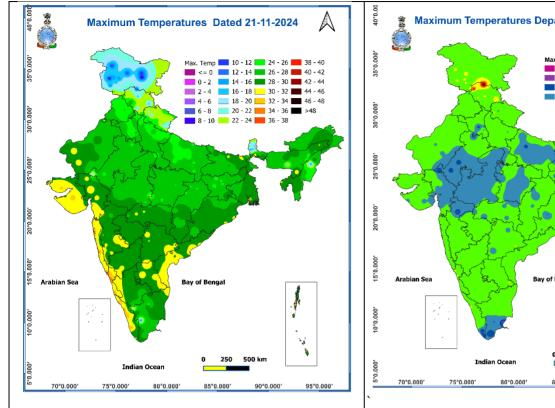
Agromet advisories for Heavy Rainfall likely over Tamil Nadu, Kerala, Andaman & Nicobar Islands, Meghalaya and Manipur:

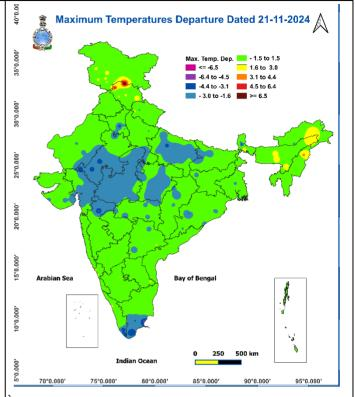
- ✓ In **Tamil Nadu**, drain out excess water from rice, cotton, sugarcane, turmeric and vegetable fields, coconut and banana orchards. Undertake propping in sugarcane. Provide mechanical support to banana plants to prevent lodging.
- ✓ In **Kerala**, provide proper drainage in rice, ginger and vegetable fields. Provide mechanical support to banana plants and strengthen the vegetable pandals.
- ✓ In **Andaman & Nicobar Islands**, shift the harvested produce of rice, coconut and Areca Nut in safe place. In transplanted vegetable fields, keep the bunds open and provide drainage facilities.
- ✓ In **Meghalaya** and **Manipur**, use hail nets or hail caps in fruit orchards to protect them from mechanical damage. Provide staking to vegetables and mechanical support to horticultural crops.



Fig. 1: Maximum Temperatures

Fig. 2: Departure of Maximum Temperatures







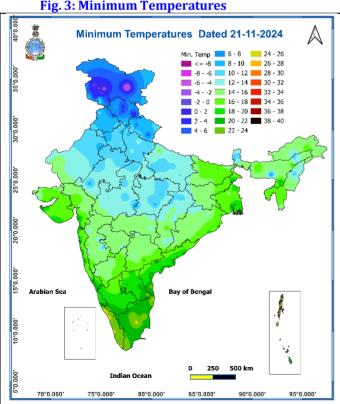


Fig. 4: Departure of Minimum Temperatures

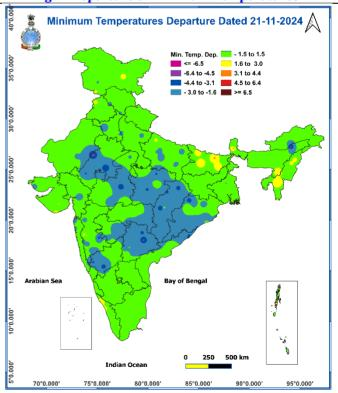
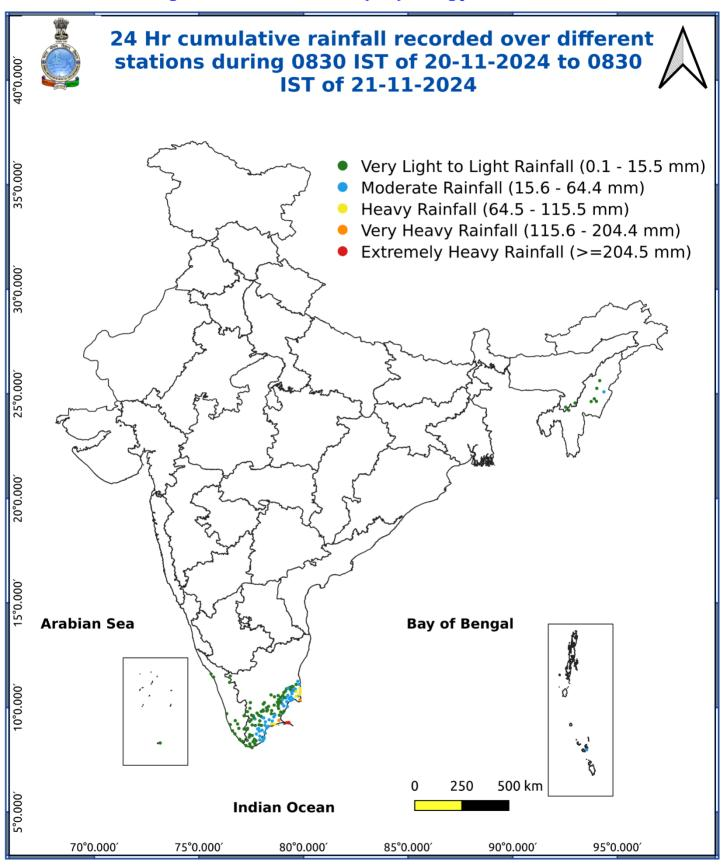






Fig. 5: Accumulated Rainfall (mm) during past 24 hours







LEGENDS

- 1. अंडमान और निकोबार द्वीपसमूह 2. अरुणाचूल प्रदेश
- 3. असम और मेघालय
- 4. नागालैंड, मणिपुर, मिजोरम और त्रिपुरा
- 5. उप-हिमालयी पश्चिम बंगाल और सिक्किम
- 6. गंगीय पश्चिम बंगाल
- 7. ओडिशा
- 8. झारखंड
- 9. बिहार
- 10. पूर्वी उत्तर प्रदेश
- 11. पश्चिम उत्तर प्रदेश
- 12. उत्तराखंड
- 13. हरियाणा, चंडीगढ़ और दिल्ली
- 14. पंजाब
- 15. हिमाचल प्रदेश
- 16. जम्मू और कश्मीर और लद्दाख
- 17. पश्चिम राजस्थान
- 18. पूर्वी राजस्थान
- 19. पश्चिम मध्य प्रदेश
- 20. पूर्वी मध्य प्रदेश
- 21. गुजरात
- 22. सौराष्ट्र
- 23. कोंकण और गोवा
- 24. मध्य महाराष्ट्र
- 25. मराठवाडा
- 26. विदर्भ
- 27. छत्तीसगढ़
- 28. तटीय आंध्र प्रदेश और यनम
- 29. तेलंगाना
- 30. रायलसीमा
- 31. तमिलनाडु, पुडुचेरी और कराईकल
- 32. तटीय कर्नाटक
- 33. आतंरिक उत्तरी कर्नाटक
- 34. आतंरिक दक्षिणी कर्नाटक
- 35. केरल और माहे
- 36. लक्षद्वीप

- 1. Andaman & Nicobar Islands
- 2. Arunachal Pradesh
- 3. Assam & Meghalava
- 4. Nagaland, Manipur, Mizoram & Tripura
- 5. Sub-Himalayan West Bengal & Sikkim
- 6. Gangetic West Bengal
- 7. Odisha
- 8. Jharkhand
- 9. Bihar
- 10. East Uttar Pradesh
- 11. West Uttar Pradesh
- 12. Uttarakhand
- 13. Haryana, Chandigarh & Delhi
- 14. Punjab
- 15. Himachal Pradesh
- 16. Jammu & Kashmir and Ladakh
- 17. West Rajasthan
- 18. East Rajasthan
- 19. West Madhya Pradesh
- 20. East Madhya Pradesh
- 21. Gujarat
- 22. Saurashtra
- 23. Konkan & Goa
- 24. Madhya Maharashtra
- 25. Marathwada
- 26. Vidarbha
- 27. Chhattisgarh
- 28. Coastal Andhra Pradesh & Yanam
- 29. Telangana
- 30. Rayalaseema
- 31. Tamilnadu, Puducherry & Karaikal
- 32. Coastal Karnataka
- 33. North Interior Karnataka
- 34. South Interior Karnataka
- 35. Kerala & Mahe
- 36. Lakshadweep

SPATIAL DISTRIBUTION (% of Stations reporting)

% Stations	Category	% Stations	Category
76-100	Widespread (WS/Most Places)	26-50	Scattered (SCT/A Few Places)
51-75	Fairly Widespread (FWS/Many Places)	1-25	Isolated (ISOL)





		1611115	1 Tobability of Occurrence (70)
		Unlikely	< 25
Hailstorm	Hot & Humid	Likely	25 - 50
-	• • • • • • • • • • • • • • • • • • • •	Very Likely	50 - 75
Dust Raising Winds	Strong Surface Winds	Most Likely	> 75
pe Dust Kuising venius	Strong Surface Wings	17/	





	DEFINITION/CRITERIA
	Heavy: 64.5 to 115.5 mm/cm *
Rain/ Snow *	Very Heavy: 115.6 to 204.4 mm/cm* Extremely Heavy: > 204.4 mm/cm *
	When maximum temperature of a station reaches ≥40° C for plains and ≥30° C for hilly regions
	(a) Based on Departure from normal
	Heat Wave: Maximum Temperature Departure from normal 4.5° C to 6.4° C.
Heat Wave	Severe Heat Wave: Maximum Temperature Departure from normal ≥6.5° C
neat wave	(b). Based on Actual maximum temperature Heat Wave: When actual maximum temperature ≥45°C.
	Severe Heat Wave: When actual maximum temperature ≥47°C
	(c). Criteria for heat wave for coastal stations When maximum temperature departure is >4.5°C from normal. Heat Wave may be described provided maximum temperature ≥37°C
	When maximum temperature remains 40°C
Warm Night	Warm Night: When minimum temperature departure 4.5 °C to 6.4 °C.
	Severe Warm Night: When minimum temperature departure >6.4 °C.
	When minimum temperature of a station $\leq 10^{\circ}\text{C}$ for plains and $\leq 0^{\circ}\text{C}$ for hilly regions. (a). Based on departure
	Cold Wave: Minimum Temperature Departure from normal -4.5 °C to -6.4 °C.
Cold Wave	Severe Cold Wave: Minimum Temperature Departure from normal ≤ -6.5 °C
Cold Wave	(b) Based on actual Minimum Temperature (for Plains only)
	Cold Wave: When Minimum Temperature is ≤ 4.0 °C
	Severe Cold Wave: When Minimum Temperature is ≤ 2.0 °C
	(c) For Coastal Stations When Minimum Temperature departure is ≤-4.5 °C & actual Minimum Temperature is ≤ 15 °C
	When minimum temperature of a station ≤10°C for plains and ≤0°C for hilly regions
Cold Day	Based on departure
Cold Day	Cold Day: Maximum Temperature Departure from normal -4.5 °C to -6.4 °C. Severe Cold Day: Maximum Temperature Departure from normal ≤ -6.5 °C
	Phenomenon of small droplets suspended in air and the horizontal visibility < 1km Moderate Fog: When the visibility between 500-200 metres
Fog	Dense Fog: when the visibility between 50- 200 metres
	Very Dense Fog: when the visibility < 50 metres
hunderstorm	Sudden electrical discharges manifested by a flash of light (Lightning) and a sharp rumbling sound (thunder)
Dust/Sand Storm	An ensemble of particles of dust or sand energetically lifted to great heights by a strong and turbulent wind.
	Ice deposits on ground
Frost	Air temperature ≤4°C (over Plains)
	A strong wind that rises suddenly, lasts for atleast 1 minute.
Squall	Moderate: Wind speed 52-61 kmph
Oquali	Severe: Wind speed 62-87 kmph Very Severe: Wind speed >87 kmph
	Effect of various waves in the sea over specific area Rough to very rough: Wind speed 41-62 kmph (22-33 knots) & Wave height 2.5-6 metre
Sea State	High to very high: Wind speed 41-62 kmph (22-33 knots) & Wave height 6-14 metre
	Phenomenal: Wind speed >117 kmph (>63 knots) & Wave height >14 metre
	Cualania Starra: Wind annual C2 97 Ironh /24 47 Ironh
	Cyclonic Storm: Wind speed 62-87 kmph (34-47 knots) Severe Cyclonic Storm: Wind speed 88-117 kmph (48-63 knots)
Cyclone	Very Severe Cyclonic Storm: Wind speed 118-165 kmph (64 - 89 knots)
Cyclone	Very Severe Cyclonic Storm: Wind speed 118-165 kmph (64 - 89 knots) Extremely Severe Cyclonic Storm: Wind speed 166-220 kmph (90 -119 knots)