





National Weather Forecasting Centre India Meteorological Department Ministry of Earth Sciences

## Sunday, December 22, 2024 Time of Issue: 2000 hours IST (NIGHT)

# All India Impact Based Weather Warning Bulletin

Weather Warnings for next 7 days is given below: (Graphics for warnings & rainfall distribution (Table 1) are given below the text:

#### 22 December (Day 1):

- **♦** Heavy rainfall (≥7 cm) very likely at isolated places over Andaman & Nicobar Islands.
- Dense fog very likely in isolated pockets of Punjab, Haryana-Chandigarh-Delhi, Uttar Pradesh, West Bengal & Sikkim, Jharkhand, Odisha, Assam & Meghalaya and Nagaland, Manipur, Mizoram & Tripura in night/morning hours.
- Cold Wave Conditions very likely in some parts of Himachal Pradesh; in isolated pockets of Jammu-Kashmir-Ladakh-Gilgit-Baltistan-Muzaffarabad.
- Ground Frost condition very likely at isolated places over Uttarakhand, Assam & Meghalaya, Nagaland, Manipur, Mizoram & Tripura and Arunachal Pradesh.
- Squally weather with wind speed 35 kmph to 45 kmph gusting to 55 kmph is likely to prevail over westcentral Bay of Bengal and adjoining southwest Bay of Bengal, along and off Andhra Pradesh coast. Fishermen are advised not to venture into these areas.

#### 23 December (Day 2):

- Thunderstorm accompanied with lightning very likely at isolated places over Rajasthan and Coastal Andhra Pradesh & Yanam.
- Dense fog very likely in isolated pockets of Punjab, Haryana-Chandigarh-Delhi, Uttar Pradesh, Rajasthan, Sub-Himalayan West Bengal & Sikkim, Odisha, Assam & Meghalaya and Nagaland, Manipur, Mizoram & Tripura in night/morning hours.
- Cold Wave Conditions very likely in isolated pockets of Himachal Pradesh and Jammu-Kashmir-Ladakh-Gilgit-Baltistan-Muzaffarabad.
- Ground Frost condition very likely at isolated places over Arunachal Pradesh, Assam & Meghalaya and Nagaland, Manipur, Mizoram & Tripura.
- Squally weather with wind speed 35 kmph to 45 kmph gusting to 55 kmph is likely to prevail over many parts of westcentral Bay of Bengal and adjoining parts of southwest Bay of Bengal, along and off Andhra Pradesh coast. Fishermen are advised not to venture into these areas.

#### 24 December (Day 3):

- ♦ Heavy rainfall (≥7 cm) very likely at isolated places over Coastal Andhra Pradesh & Yanam, Odisha.
- Thunderstorm accompanied with lightning very likely at isolated places over Coastal Andhra Pradesh & Yanam, Rayalaseema.
- Dense fog very likely in isolated pockets of Himachal Pradesh, Punjab, Haryana-Chandigarh-Delhi, Sub-Himalayan West Bengal & Sikkim, Assam & Meghalaya and Nagaland, Manipur, Mizoram & Tripura in night/morning hours.
- Cold wave to severe cold wave Conditions very likely in some parts of Himachal Pradesh; Cold wave Conditions in some parts of Jammu-Kashmir-Ladakh-Gilgit-Baltistan-Muzaffarabad.
- Ground Frost condition very likely at isolated places over Himachal Pradesh, Arunachal Pradesh, Assam & Meghalaya and Nagaland, Manipur, Mizoram & Tripura.
- Squally weather with wind speed 35 kmph to 45 kmph gusting to 55 kmph is likely to prevail over some parts of westcentral Bay of Bengal and adjoining parts of southwest Bay of Bengal, along and off south Andhra Pradesh coast. Fishermen are advised not to venture into these areas.





## 25 December (Day 4):

- ✤ Heavy rainfall (≥7 cm) likely at isolated places over Coastal Andhra Pradesh & Yanam& Tamil Nadu, Puducherry & Karaikal.
- Thunderstorm accompanied with lightning likely at isolated places over Coastal Andhra Pradesh & Yanam, Rayalaseema and Tamil Nadu, Puducherry & Karaikal.
- Dense fog likely in isolated pockets of Himachal Pradesh, Punjab, Haryana-Chandigarh in night/morning hours.
- Cold wave to severe cold wave Conditions likely in some parts of Himachal Pradesh; Cold wave Conditions in some parts of Jammu-Kashmir-Ladakh-Gilgit-Baltistan-Muzaffarabad.
- **Solution** Ground Frost condition likely at isolated places over Himachal Pradesh.
- Squally weather with wind speed 35 kmph to 45 kmph gusting to 55 kmph is likely to prevail over few parts of westcentral Bay of Bengal and adjoining parts of southwest Bay of Bengal, along and off south Andhra Pradesh and Tamil Nadu coasts. Fishermen are advised not to venture into these areas.

## 26 December (Day 5):

- ✤ Heavy rainfall (≥7 cm) likely at isolated places over Coastal Andhra Pradesh & Yanam & Tamil Nadu, Puducherry & Karaikal.
- Thunderstorm accompanied with lightning likely at isolated places over West Madhya Pradesh, Madhya Maharashtra, Coastal Andhra Pradesh & Yanam, Rayalaseema and Tamil Nadu, Puducherry & Karaikal.
- **Dense fog** likely in isolated pockets of Himachal Pradesh in night/morning hours.
- Cold wave to severe cold wave Conditions very likely in some parts of Himachal Pradesh; Cold wave Conditions in some parts of Jammu-Kashmir-Ladakh-Gilgit-Baltistan-Muzaffarabad.
- **Solution** Ground Frost condition likely at isolated places over Himachal Pradesh.

## 27 December (Day 6):

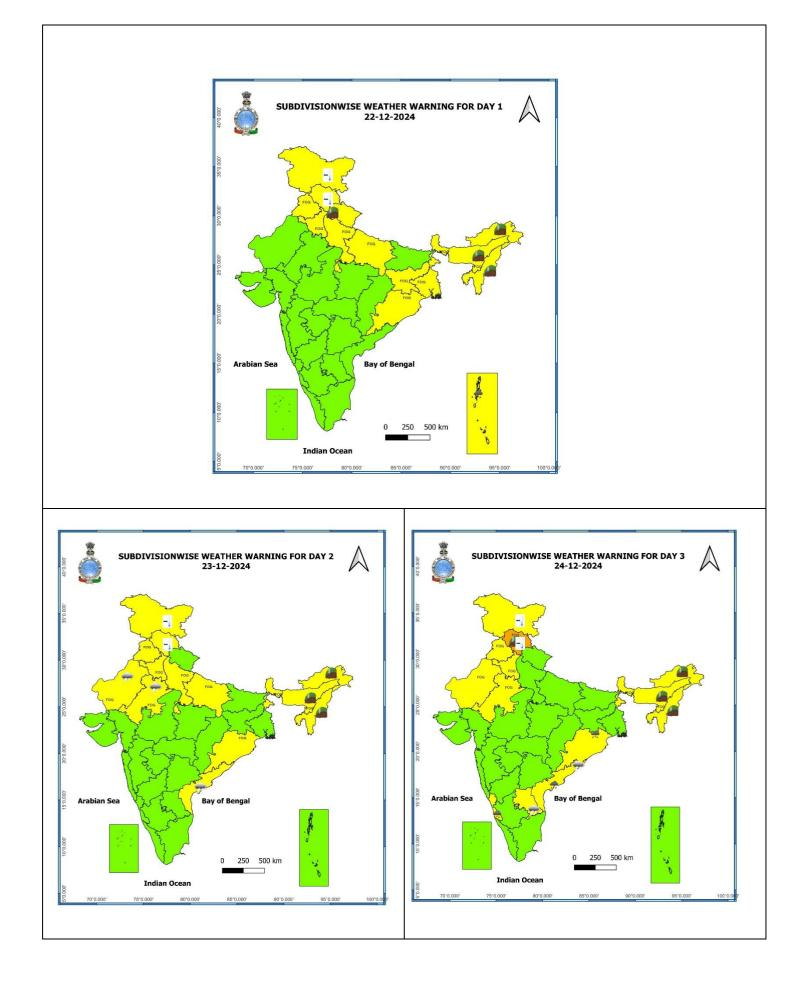
Thunderstorm accompanied with hailstorm & lightning likely at isolated places over northwest India except East Uttar Pradesh.

## 28 December (Day 7):

Thunderstorm accompanied with hailstorm & lightning likely at isolated places over northwest India except East Uttar Pradesh.



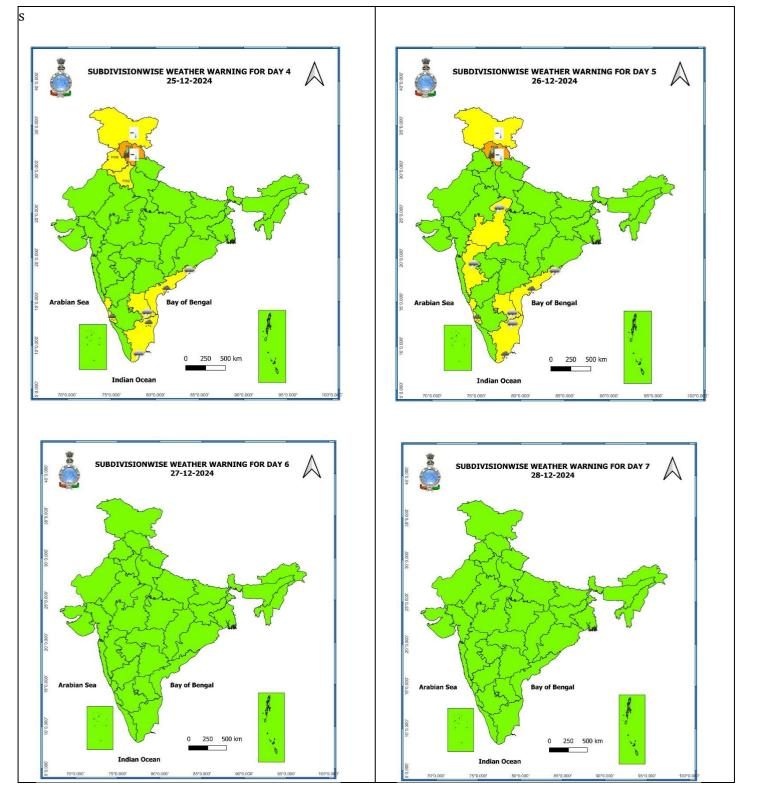








#### National Weather Forecasting Centre India Meteorological Department Ministry of Earth Sciences



- Action may be taken based on ORANGE AND RED COLOUR warnings.
- Vulnerable regions likely urban and hilly areas action may be initiated for heavy rainfall warning.
- As the lead period increases forecast accuracy decreases.





Table-1

	7 Day	s Rainfal	ll Foreca	st				
S. No.	Subdivision	22-Dec	23-Dec	24-Dec	25-Dec	26-Dec	27-Dec	28-Dec
5. NO.		Day 1	Day 2	Day 3	Day 4	Day 5	Day 6	Day 7
1	ANDAMAN & NICOBAR ISLANDS	FWS	SCT	ISOL	ISOL	SCT	FWS	FWS
2	ARUNACHAL PRADESH	ISOL	ISOL	ISOL	DRY	DRY	DRY	DRY
3	ASSAM & MEGHALAYA	ISOL	DRY	DRY	DRY	DRY	DRY	DRY
4	NAGALAND, MANIPUR, MIZORAM & TRIPURA	DRY	DRY	DRY	DRY	DRY	DRY	DRY
5	SUB-HIMALAYAN WEST BENGAL & SIKKIM	ISOL	ISOL	ISOL	ISOL	DRY	DRY	DRY
6	GANGETIC WEST BENGAL	DRY	DRY	DRY	DRY	DRY	DRY	DRY
7	ODISHA	DRY	DRY	ISOL	ISOL	DRY	DRY	DRY
8	JHARKHAND	DRY	DRY	ISOL	DRY	DRY	DRY	DRY
9	BIHAR	DRY	DRY	DRY	DRY	DRY	DRY	DRY
10	EAST UTTAR PRADESH	DRY	DRY	ISOL	DRY	DRY	ISOL	ISOL
11	WEST UTTAR PRADESH	DRY	ISOL	ISOL	DRY	DRY	ISOL	SCT
12	UTTARAKHAND	DRY	ISOL	ISOL	DRY	DRY	ISOL	SCT
13	HARYANA CHANDIGARH & DELHI	DRY	ISOL	DRY	DRY	ISOL	FWS	ISOL
14	PUNJAB	DRY	ISOL	DRY	DRY	ISOL	FWS	ISOL
15	HIMACHAL PRADESH	ISOL	SCT	ISOL	DRY	DRY	SCT	SCT
16	JAMMU & KASHMIR AND LADAKH	DRY	ISOL	ISOL	DRY	ISOL	ISOL	ISOL
17	WEST RAJASTHAN	ISOL	ISOL	DRY	DRY	DRY	ISOL	ISOL
18	EAST RAJASTHAN	ISOL	ISOL	DRY	DRY	ISOL	SCT	ISOL
19	WEST MADHYA PRADESH	DRY	ISOL	ISOL	DRY	ISOL	SCT	ISOL
20	EAST MADHYA PRADESH	DRY	DRY	ISOL	DRY	DRY	ISOL	ISOL
21	GUJARAT REGION	DRY	DRY	DRY	DRY	ISOL	ISOL	ISOL
22	SAURASHTRA & KUTCH	DRY	DRY	DRY	DRY	ISOL	ISOL	ISOL
23	KONKAN & GOA	DRY	DRY	DRY	DRY	ISOL	ISOL	DRY
24	MADHYA MAHARASHTRA	DRY	DRY	DRY	DRY	ISOL	ISOL	ISOL
25	MARATHAWADA	DRY	DRY	DRY	DRY	ISOL	ISOL	ISOL
26	VIDARBHA	DRY	DRY	DRY	DRY	ISOL	ISOL	ISOL
27	CHHATTISGARH	DRY	DRY	DRY	DRY	DRY	ISOL	ISOL
28	COASTAL ANDHRA PRADESH & YANAM	ISOL	ISOL	SCT	SCT	ISOL	ISOL	ISOL
29	TELANGANA	ISOL	ISOL	ISOL	ISOL	ISOL	DRY	DRY
30	RAYALASEEMA	ISOL	ISOL	SCT	SCT	SCT	ISOL	ISOL
31	TAMILNADU PUDUCHERRY & KARAIKAL	ISOL	ISOL	ISOL	SCT	SCT	ISOL	ISOL
32	COASTAL KARNATAKA	DRY	DRY	DRY	ISOL	SCT	SCT	DRY
33	NORTH INTERIOR KARNATAKA	ISOL	DRY	DRY	ISOL	SCT	ISOL	DRY
34	SOUTH INTERIOR KARNATAKA	ISOL	DRY	DRY	ISOL	SCT	ISOL	DRY
35	KERALA & MAHE	ISOL	ISOL	DRY	DRY	ISOL	ISOL	ISOL
36	LAKSHADWEEP	DRY	DRY	DRY	DRY	DRY	DRY	DRY

• As the lead period increases forecast accuracy decreases.







National Weather Forecasting Centre India Meteorological Department Ministry of Earth Sciences

#### Impact expected due to dense fog in the night /morning hour:

- Transport and Aviation:
  - May affect some airports, highways and railway routes in the areas of met- sub-division.
  - Difficult driving conditions with slower journey times.
  - Unless taken precautionary measures, it may lead to some road traffic collisions.
- Power Sector:
  - Chances of Tripping of Power lines in the very dense fog routes.

#### Human Health:

- Lung related health impacts: Dense fog contains particulate matter and other pollutants and in case exposed it gets lodged in the lungs, clogging them and decreasing their functional capacity which increases episodes of wheezing, coughing and shortness of breath.
- Impact on people having asthma bronchitis: Long time exposure to dense fog may cause respiratory problem for people having asthma bronchitis and other lung related health problems.
- Eye Irritation: Dense fog contains pollutions of various types and these Pollutants in the air if exposed may tend to irritate the membranes of the eye causing various infections leading to redness or swelling of the eye.

#### **Action suggested:**

- Transport and Aviation:
  - Be careful while driving or outing through any transport.
  - Use fog lights during driving.
  - Be in touch with airlines, railways and state transport for schedule of your journey.

#### Power Sector:

- To keep ready Maintenance Team
- Human Health: To avoid outing until unless emergency and to cover the face.

#### Impact expected due to cold wave/severe cold wave conditions:

- An increased likelihood of various illnesses like flu, running/ stuffy nose or nosebleed, which usually set in or get aggravated due to prolonged exposure to cold.
- Do not ignore shivering. It is the first sign that the body is losing heat. Get Indoors.
- Frostbite can occur due to prolonged exposure to cold. The skin turns pale, hard and numb and eventually black blisters appear on exposed body parts such as fingers, toes, nose and or earlobes. Severe frostbite needs immediate medical attention and treatment.
- Impact on agriculture, crop, livestock, water supply, transport and power sector at some places.

#### **Action suggested:**

- Wear several layers of loose fitting, light weight; warm woolen clothing.
- Cover your head, neck, hands and toes adequately as majority of heat loss occurs through these body parts. Wear several layers of loose fitting, light weight; warm woolen clothing rather than one layer of heavy cloth.
- Eat vitamin-C rich fruits & vegetable and drink sufficient fluids preferably warm fluids to maintain adequate immunity.
- Avoid or limit outdoor activities.
- Keep dry, if wet, change cloths immediately to prevent loss of body heat. Wear insulated/waterproof shoes.
- Warm the affected area of the body slowly with lukewarm water; do not rub the skin vigorously.
- If the affected skin area turns black, immediately consult a doctor.
- Maintain ventilation while using Heaters to avoid inhaling toxic fumes.
- Take safety measures while using electrical and gas heating devices.
- Extreme care needed for vulnerable people.
- Seek medical attention as soon as possible for someone suffering from frostbite/ Hypothermia.
- Protect livestock from cold weather.





National Weather Forecasting Centre India Meteorological Department Ministry of Earth Sciences

## Agromet advisories for Heavy Rainfall / Cold Wave likely over various parts of the country

• In Jammu & Kashmir, Himachal Pradesh, Uttarakhand, Arunachal Pradesh, Meghalaya, Nagaland and Manipur, apply light and frequent irrigation to the standing crops in the evening to protect them from low-temperature stress or cold injuries. Use mulching and cover vegetable nurseries and young fruit plants with straw/polythene sheets to maintain optimum soil temperature.

### Livestock

• To protect from cold, keep cattle inside the sheds during night and provide dry bedding. Also keep the chicks warm by providing artificial light in the poultry sheds.

## Legends & abbreviations:

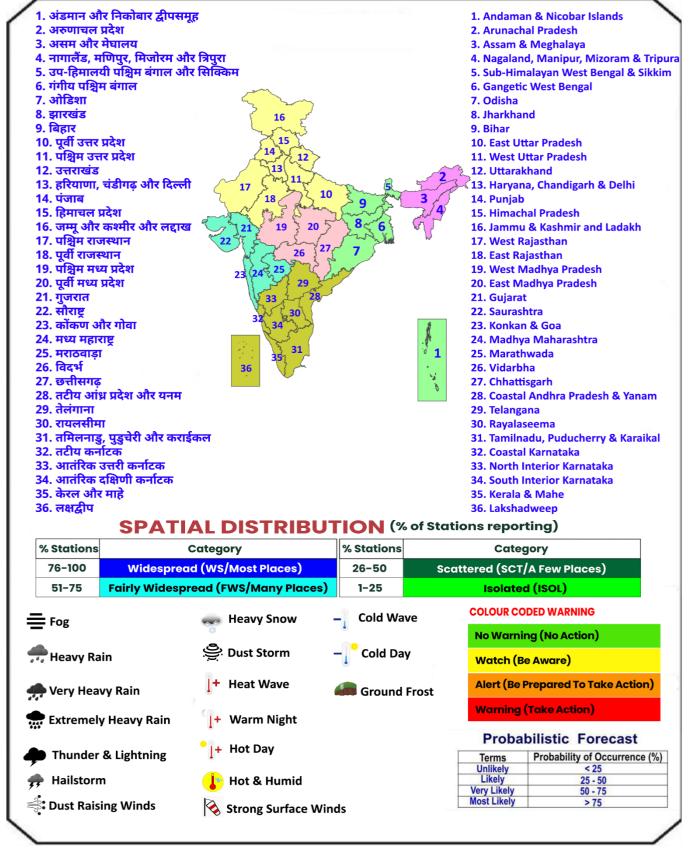
- Heavy Rain: 64.5-115.5mm; Very Heavy Rain: 115.6-204.4mm; Extremely Heavy Rain: >204.4mm.
- Obsy.: Observatory; AWS: Automatic Weather Station; ARG: Automatic Rain Gauge; dist.: District: NH: National Highway; KVK: Krishi Vigyan Kendra; DVC: Damodar Valley Corporation; PTO: Part Time Office, Aero: Aerodrome, IAF: Indian Air Force.
- **\*** Region wise classification of meteorological Sub-Divisions:
  - Northwest India: Western Himalayan Region (Jammu-Kashmir-Ladakh-Gilgit-Baltistan-Muzaffarabad, Himachal Pradesh and Uttarakhand); Punjab, Haryana-Chandigarh-Delhi; West Uttar Pradesh, East Uttar Pradesh, West Rajasthan and East Rajasthan.
  - **Central India:** West Madhya Pradesh, East Madhya Pradesh, Vidarbha and Chhattisgarh.
  - **East India:** Bihar, Jharkhand, Sub-Himalayan West Bengal & Sikkim; Gangetic West Bengal, Odisha and Andaman & Nicobar Islands.
  - Northeast India: Arunachal Pradesh, Assam & Meghalaya and Nagaland, Manipur, Mizoram & Tripura.
  - West India: Gujarat Region, Saurashtra & Kutch, Konkan & Goa, Madhya Maharashtra and Marathawada.
  - **South India:** Coastal Andhra Pradesh & Yanam, Telangana, Rayalaseema, Coastal Karnataka, North Interior Karnataka, South Interior Karnataka, Kerala & Mahe, Tamil Nadu, Puducherry & Karaikal and Lakshadweep.





#### National Weather Forecasting Centre India Meteorological Department Ministry of Earth Sciences

## **LEGENDS**



\* Red colour warning does not mean "Red Alert", Red colour warning means "Take Action".

Forecast and Warning for any day is valid from 0830 hours IST of day till 0830 hours IST of next day.

For more details, kindly visit https://mausam.imd.gov.in or contact: 011-2434-4599 (Service to the Nation since 1875)





#### National Weather Forecasting Centre India Meteorological Department Ministry of Earth Sciences

	Heavy: 64.5 to 115.5 mm/cm *
Rain/ Snow *	Very Heavy: 115.6 to 204.4 mm/cm* Extremely Heavy: > 204.4 mm/cm *
	When maximum temperature of a station reaches ≥40° C for plains and ≥30° C for hilly regions (a) Based on Departure from normal
	Heat Wave: Maximum Temperature Departure from normal 4.5° C to 6.4° C.
Heat Wave	Severe Heat Wave: Maximum Temperature Departure from normal ≥6.5° C (b). Based on Actual maximum temperature
	Heat Wave: When actual maximum temperature ≥45°C.
	Severe Heat Wave: When actual maximum temperature ≥47°C
	( c). Criteria for heat wave for coastal stations When maximum temperature departure is >4.5°C from normal. Heat Wave may be described provided maximum temperature ≥37°C
	When maximum temperature remains 40°C
Warm Night	Warm Night:         When minimum temperature departure 4.5 °C to 6.4 °C.           Severe Warm Night:         When minimum temperature departure >6.4 °C.
	When minimum temperature of a station $\leq 10^{\circ}$ C for plains and $\leq 0^{\circ}$ C for hilly regions. (a). Based on departure
	Cold Wave: Minimum Temperature Departure from normal -4.5 °C to -6.4 °C.         Severe Cold Wave: Minimum Temperature Departure from normal ≤ -6.5 °C
Cold Wave	(b) Based on actual Minimum Temperature (for Plains only)
	Cold Wave : When Minimum Temperature is ≤ 4.0 °C
	Severe Cold Wave: When Minimum Temperature is ≤ 2.0 °C
	( c) For Coastal Stations When Minimum Temperature departure is ≤-4.5 °C & actual Minimum Temperature is ≤ 15 °C
	When minimum temperature of a station $\leq 10^{\circ}$ C for plains and $\leq 0^{\circ}$ C for hilly regions
Cold Day	Based on departure
Cold Day	Cold Day: Maximum Temperature Departure from normal -4.5 °C to -6.4 °C. Severe Cold Day: Maximum Temperature Departure from normal ≤ -6.5 °C
	Phenomenon of small droplets suspended in air and the horizontal visibility < 1km Moderate Fog: When the visibility between 500-200 metres
Fog	Dense Fog: when the visibility between 50- 200 metres
	Very Dense Fog: when the visibility < 50 metres
Thunderstorm	Sudden electrical discharges manifested by a flash of light (Lightning) and a sharp rumbling sound (thunder)
Dust/Sand Storm	An ensemble of particles of dust or sand energetically lifted to great heights by a strong and turbulent wind.
-	Ice deposits on ground
Frost	Air temperature ≤4°C ( over Plains)
	A strong wind that rises suddenly, lasts for atleast 1 minute.
Squall	Moderate: Wind speed 52-61 kmph Severe: Wind speed 62-87 kmph
- quant	Very Severe: Wind speed 62-87 kmph
	Effect of various waves in the sea over specific area
	Rough to very rough: Wind speed 41-62 kmph (22-33 knots) & Wave height 2.5-6 metre
Sea State	High to very high: Wind speed 63-117 kmph ( 34-63 knots) & Wave height 6-14 metre Phenomenal: Wind speed >117 kmph (>63 knots) & Wave height >14 metre
	Cyclonic Storm: Wind speed 62-87 kmph (34-47 knots)
Cyclone	Severe Cyclonic Storm:         Wind speed 88-117 kmph (48-63 knots)           Very Severe Cyclonic Storm:         Wind speed 118-165 kmph (64 - 89 knots)
	Extremely Severe Cyclonic Storm: Wind speed 166-220 kmph (90 -119 knots)
	Super Cyclone Strom: Wind speed >220 kmph (>119 knots)