

National Weather Forecasting Centre India Meteorological Department Ministry of Earth Sciences

Tuesday, October 03, 2023 Time of Issue: 1945 hours IST (NIGHT)

All India Impact Based Weather Warning Bulletin

03 October (Day 1):

- Heavy to very heavy rainfall very likely at isolated places over East Uttar Pradesh, West Bengal & Sikkim, Jharkhand, Odisha, Assam & Meghalaya, south Kerala; Heavy rainfall at isolated places over Chhattisgarh, Andaman & Nicobar Islands, Bihar, Arunachal Pradesh, Nagaland, Manipur, Mizoram & Tripura, Tamil Nadu.
- ❖ Thunderstorm with lightning & gusty winds very likely at isolated places over Kerala & Mahe, Lakshadweep; with lightning at isolated places over East Uttar Pradesh, East Madhya Pradesh, Chhattisgarh, Vidarbha, Andaman & Nicobar Islands, West Bengal & Sikkim, Bihar, Jharkhand, Odisha, Arunachal Pradesh, Assam & Meghalaya, Nagaland, Manipur, Mizoram & Tripura, Coastal Andhra Pradesh and Tamil Nadu, Puducherry & Karaikal.
- ❖ Squally wind (speed of 45-55 kmph gusting to 65 kmph) very likely over Westcentral & adjoining Northwest Bay of Bengal, Gulf of Mannar; Squally weather speed of 40-45 kmph gusting to 55 kmph over Lakshadweep, Comorin area and south Kerala coast. Fishermen are advised not to venture into these areas.

04 October (Day 2):

- ❖ Heavy to very heavy rainfall very likely at isolated places over West Bengal & Sikkim, Arunachal Pradesh, Assam & Meghalaya; Heavy rainfall at isolated places over Andaman & Nicobar Islands, Bihar, Jharkhand, Odisha, Nagaland, Manipur, Mizoram & Tripura.
- ❖ Thunderstorm with lightning & gusty winds (speed 30-40 kmph) very likely at isolated places over Kerala & Mahe; with lightning at isolated places over East Uttar Pradesh, Chhattisgarh, Andaman & Nicobar Islands, West Bengal & Sikkim, Bihar, Jharkhand, Arunachal Pradesh, Assam & Meghalaya, Nagaland, Manipur, Mizoram & Tripura.
- ❖ Squally wind (speed of 45-55 kmph gusting to 65 kmph) very likely over Gulf of Mannar; Squally weather speed of 40-45 kmph gusting to 55 kmph over Lakshadweep, Comorin area and south Kerala coast. Fishermen are advised not to venture into these areas.

05 October (Day 3):

- Heavy to very heavy rainfall very likely at isolated places over Gangetic West Bengal, Arunachal Pradesh, Assam & Meghalaya; Heavy rainfall at isolated places over Andaman & Nicobar Islands, Bihar, Sub-Himalayan West Bengal & Sikkim, Nagaland, Manipur, Mizoram & Tripura.
- ❖ Thunderstorm with lightning & gusty winds (speed 30-40 kmph) very likely at isolated places over Andaman & Nicobar Islands; with lightning likely at isolated places over Bihar, Jharkhand and Gangetic West Bengal.

राष्ट्रीय मौसम पूर्वानुमान केन्द्र भारत मौसम विज्ञान विभाग पृथ्वी विज्ञान मंत्रालय



National Weather Forecasting Centre India Meteorological Department Ministry of Earth Sciences

06 October (Day 4):

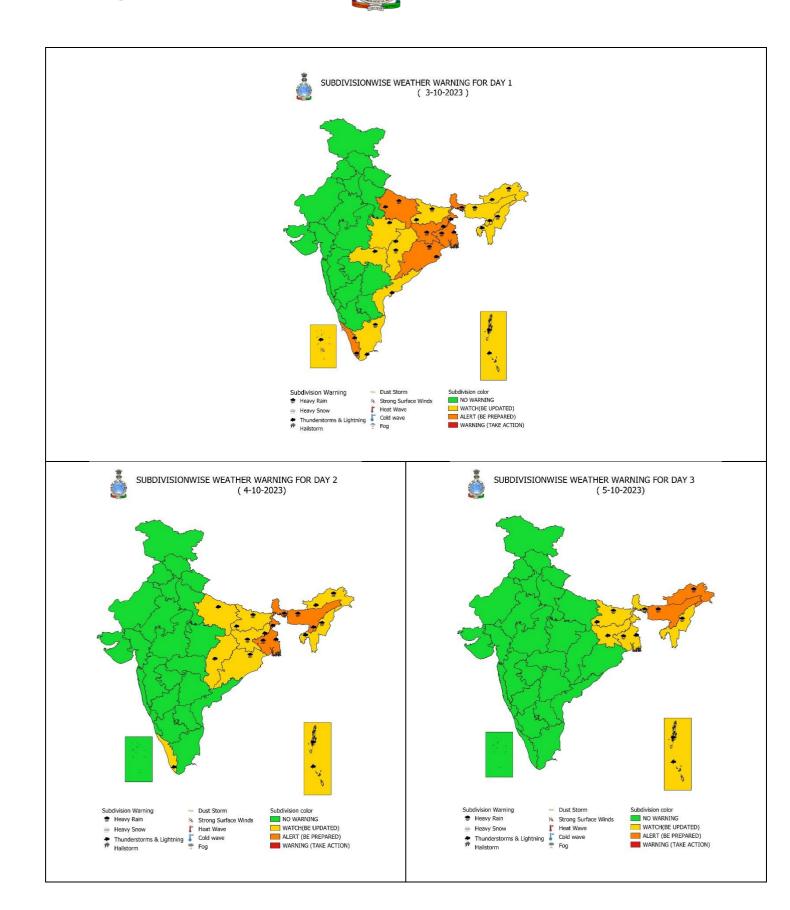
- ❖ Heavy to very heavy rainfall likely at isolated places over Assam & Meghalaya; Heavy rainfall at isolated places over Andaman & Nicobar Islands, Arunachal Pradesh, Nagaland, Manipur, Mizoram & Tripura.
- ❖ Thunderstorm with lightning & gusty winds (speed 30-40 kmph) likely at isolated places over Andaman & Nicobar Islands.

07 October (Day 5):

- ❖ Heavy rainfall likely at isolated places over Andaman & Nicobar Islands and Assam & Meghalaya.
- **❖ Thunderstorm with lightning & gusty winds (speed 30-40 kmph)** likely at isolated places over Andaman & Nicobar Islands.

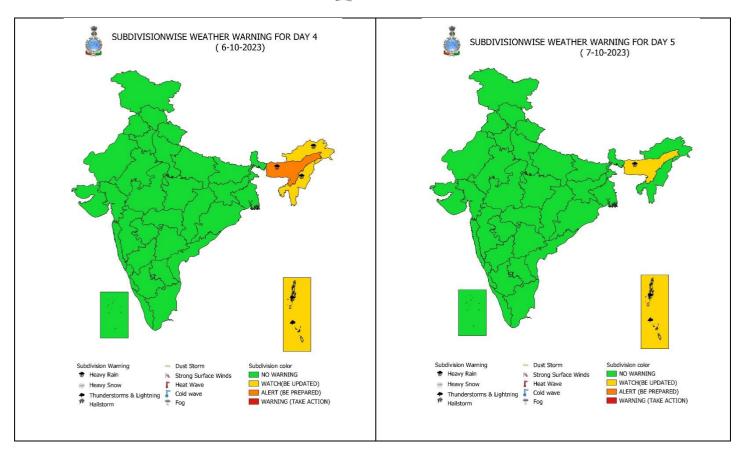


National Weather Forecasting Centre India Meteorological Department Ministry of Earth Sciences





National Weather Forecasting Centre India Meteorological Department Ministry of Earth Sciences



Impact & Action Suggested due to very heavy rainfall over West Bengal & Sikkim on 03^{rd} & 04^{th} October, Jharkhand, Odisha and south Kerala on 03^{rd} October; Arunachal Pradesh on 04^{th} & 05^{th} October; over Assam & Meghalaya during 04^{th} - 06^{th} October, 2023.

A. Impact Expected

- ❖ Localized Flooding of roads, water logging in low lying areas and closure of underpasses mainly in urban areas of the above region.
- Occasional reduction in visibility due to heavy rainfall.
- ❖ Disruption of traffic in major cities due to water logging in roads leading to increased travel time.
- Minor damage to kutcha roads.
- ❖ Possibilities of damage to vulnerable structure.
- Localized Landslides/Mudslides in the hilly areas.
- ❖ Damage to horticulture and standing crops in some areas due to inundation.
- ❖ It may lead to riverine flooding in some river catchments (for riverine flooding please visit Web page of CWC).

B. Action Suggested

- Check for traffic congestion on your route before leaving for your destination.
- Follow any traffic advisories that are issued in this regard.
- ❖ Avoid going to areas that face the water logging problems often.

Avoid staying in vulnerable structure





Forecasted Flash Flood Threat (FFFT) till 2330 IST of 03-10-2023:

Moderate flash flood threat likely over few watersheds & neighbourhoods of following Met Sub-divisions during next 6 hours.

Chhattisgarh - Balarampur and Korea districts.

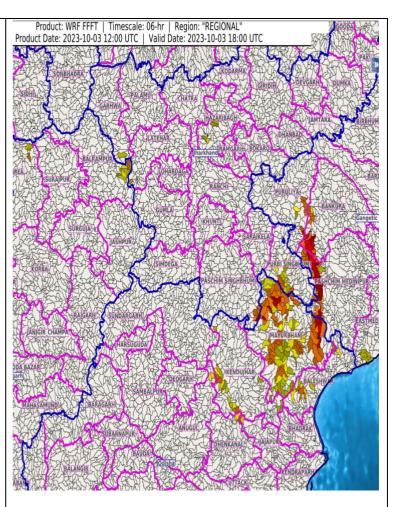
Odisha - Baleshwar, Kendujhar and Mayurbhanj districts.
Gangetic West Bengal - Bankura, Eastmednipur, Pashchim Medinipur and Puruliya districts.
Jharkhand - Garhwa, Hazaribagh, Latehar and West Singhbhum districts.

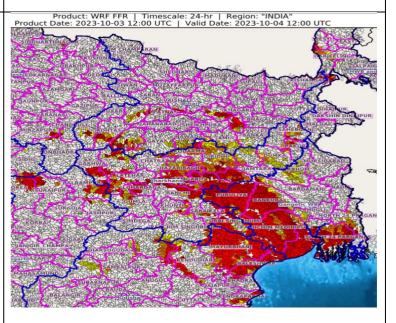
Surface runoff/ Inundation may occur at some fully saturated soils & low-lying areas over AoC as shown in map due to expected rainfall occurrence in next 6 hours.

24 hours Outlook for the Flash Flood Risk (FFR) till 1730 IST of 04-10-2023 :

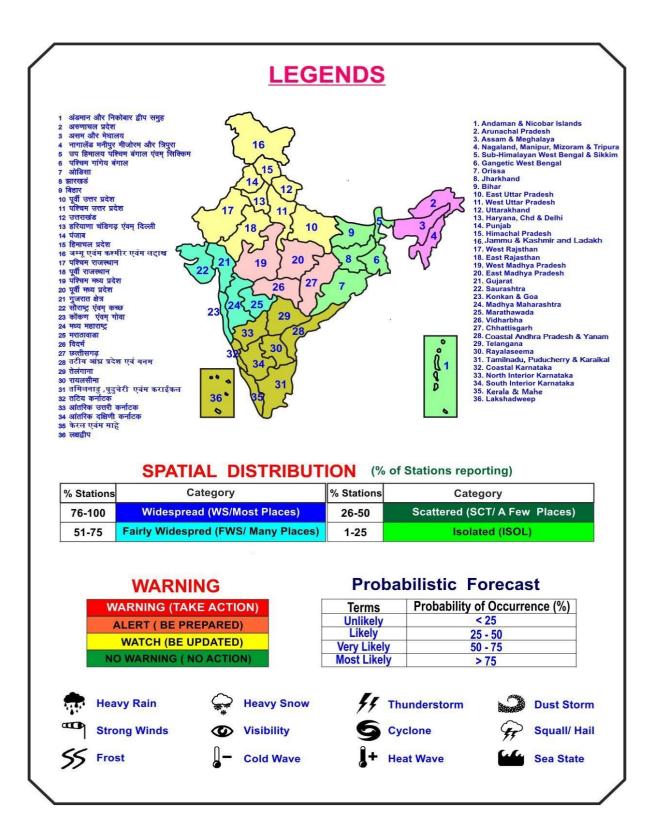
Moderate to High flash flood risk likely over few watersheds & neighbourhoods of Jharkhand adjoining Chattisgarh and Bihar, Odisha, Gangetic West Bengal and SHWB & Sikkim Met Sub-divisions during next 24 hours.

Surface runoff/ Inundation may occur at some fully saturated soils & low-lying areas over AoC as shown in map due to expected rainfall occurrence in next 24 hours.









Kindly download MAUSAM APP for location specific forecast & warning, MEGHDOOT APP for Agromet advisory and DAMINI APP for Lightning Warning & visit state MC/RMC websites for district wise warning.