| DISTRICT DISASTER MANAGEMENT AUTHORITY<br>KULGAM |  |           |  |
|--|--|-----------|--|
| District Disaster Manag                          | ement Plan<br>Prepared by<br>DDMA Kulgam |           |  |
|  | Year                                     | 2021-2022 |  |
|  |  |           |  |
| CHAIRPERSON- DEPUTY CO                           | ) M M I S S I O N E R                    | L KULGAM  |  |

District Disaster Management Plan Kulgam (2021-22)

Prepared by

District Disaster Management Authority Kulgam

(Chairperson DDMA)

**Deputy Commissioner** 

# Kulgam

#### **Profile of the District**

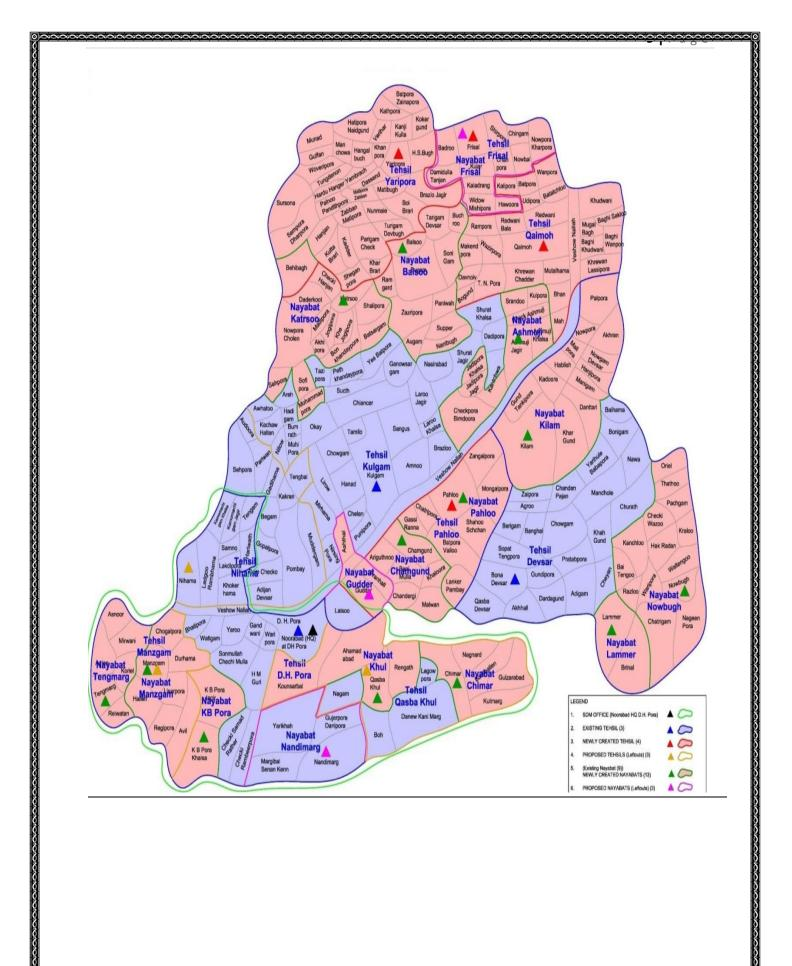
Kulgam a newly created District came into existence after being carved out from District Anantnag in the year 2007. Administratively it became fully functional with effect from 2<sup>nd</sup> April, 2007. Kulgam is known for a religious saint (Syed Simnan Sahib), who gave it the name "Kulgam" ("Kul" means "clan" in Sanskrit; "gam" in Sanskrit means "village"), because he lost something in the stream. Syed Simnan came from a place called Simnan in Iran. Travelling in the Kashmir valley, he came to Kulgam and liked the spot on a cliff overlooking the river Veshaw. Nallah Veshaw which drains most of the northern face of Pir-Panchal is the main left bank tributary of river Jhelum and traverses through District Kulgam. Before, confluence of Veshaw with the Jhelum it gets broken off into a number of channels providing drinking water facilities and irrigation to huge tracts of the land of the District. Kulgam a picturesque town at 33°38'24" N 75°01'12" E nestled in the lap of Pir-Panchal Range. This town is on the bank of river veshew across the spread of which are the foothills of the Pir-Panchal Mountains. Ahrabal has meadows and a waterfall. It has its origin from a spring called Kounser Naag located in the mountain range of Pir Panjaal.

Kulgam is an important place in south Kashmir. Kulgam connects, and its boundaries touch, all the three districts Shopian, Pulwama, and Anantnag of south Kashmir. The topography of Kulgam is scenic, and it is surrounded on all sides by small streams orchards; paddy farms and a scenic Karewa with a big portion of plain area and fields.

| S. No. | Description       | Unit        | Magnitude               |
|--------|-------------------|-------------|-------------------------|
| 1.     | Geographical Area | 1067 Sq. Km | 33°38'24" N 75°01'12" E |
| 2.     | Sub-Division      | 01          |                         |

| 3.  | Tehsil                    | 07             |  |
|-----|---------------------------|----------------|--|
| 4.  | Block                     | 11             |  |
| 5.  | Village                   | 273 (6 Un-     |  |
|     |                           | Inhabited)     |  |
| 6.  | Panchayat                 | 167            |  |
| 7.  | Nayabats                  | 21             |  |
| 8.  | Municipal Committee       | 04             |  |
| 9.  | Population                | 4.24 lac ( as  |  |
|     |                           | per SECC       |  |
|     |                           | 2011)          |  |
| 10. | Schedule Tribe Population | 0.26 lac ( as  |  |
|     |                           | per SECC       |  |
|     |                           | 2011)          |  |
| 11  | Households                | 73728 ( as per |  |
|     |                           | SECC 2011)     |  |
| 12. | Patwar Halqas             | 63             |  |

## <u>Map of Kulgam</u>



## Hazard Profile of the District

| S. No | Hazard                                   | Probability of<br>Occurrence                                   | Areas Affected   |  |
|-------|--|--|--|--|
|       | Floods                                   | During the months of<br>May, June, July,<br>August & September | Whole District   |  |
|       | Snow Avalanches,<br>Snow Storm           | Winter mainly  | Tehsil Devsar, DH Pora &<br>Pahloo.  |  |
|       | Cloudburst                               | Autumn (September)   | Tehsil Devsar, DH Pora &<br>Pahloo.  |  |
|       | Windstorm                                | Autumn/Spring  | Whole District   |  |
|       | Hailstorm                                | Spring (March-May)   | Whole District   |  |
|       | Earthquakes                              | Any time   | Whole District   |  |
|       | Landslides                               | Summer/Autumn  | Tehsil Devsar, DH Pora & Pahloo.   |  |
|       | Lightning                                | Any time   | Whole District   |  |
|       | Drought                                  | Medium   | Tehsil DH Pora   |  |
|       | Fire                                     | Any time   | Urban areas (congestion)   |  |
|       | Forest Fires                             | Autumn   |  |  |
|       | Tourism/Crowd<br>Management/<br>Stampede |  | Religious places: Ziyarat<br>Shareef Mir Syed Ali<br>Simnani (R.A) Kulgam,<br>Ziyarat Shareef Noor Shah<br>Baghdadi (R.A) Waltengoo<br>Kund, Ziyarat Shareef<br>Rahim Sahib Bindoo (R.A)<br>Nawa and Ziyarat Shareef<br>Sheikh Noor ud Din<br>Noorani (R.A) Chimmer. |  |
|       | Biological Hazards                       | Any time   | Whole District   |  |
|       | Mines                                    |  |  |  |

| Drowning          | Spring/Summer                  | Areas along river veshaw |
|-------------------|--------------------------------|--------------------------|
| Railway Accidents | Any time                       | Along railway line       |
| Road Accidents    | Any time                       | Whole District           |
|                   | Winter December to<br>February | Whole District           |

## **Recent Major Disaster Events in the District**

Kulgam district has traditionally witnessed several disasters in the recent past vizfloods, snow avalanches, snow storm, cloudburst, forest fire, earthquake and landslides. The disasters do not have specific locations. In fact, they tend to occur throughout length and breadth of the district affecting all and sundry. The disasters that have hit the district have left trails of death and destruction.

In 2005 ferocious snowstorm over took Waltangoo Nad- a tribal hamlet in Devsar tehsil of Kulgam district. Ferocious disaster literally devastated more than 200 houses besides burying 158 persons alive and displacing thousands of souls.

During 2014 deluge district administration in collaboration with NGOs, social organization and volunteers have not only responded to the disasters with unparalleled bravery but also recovered from the unprecedented deluge within the shortest possible time.

The reasons for huge losses are attributed to insufficient public awareness, lack of equipment and machinery, lack of early warning system, inadequate financial resources, unskilled human resource and lack of well-knit communication system.

The September 2014 floods claimed 05 lives besides injuries to 37 persons. As many as 3365 houses were destroyed, of which 339 were damaged fully. This apart 7799 livestock heads were dead, in addition 11867 kanals of land was completely washed away while crops of 3.5 Lac kanals of land witnessed destruction. On infrastructure side 35 bridges, 121.57 road length, 158 water supply schemes, Ht/LT and Sub-stations of Power development department were destroyed affecting across length and breadth of district.

## <u>Earthquake</u>

The Jammu and Kashmir is the western most extension of the Himalayan mountain range in India. It is classified in Seismic Zone IV and V, with intensity MSK of VIII to IX or more.

Table below provides a rough sketch of the earthquakes that have struck the state.

| 6th June 1828      | Mw 6.0 |
|--------------------|--------|
| 1863               | Mw 7.0 |
| 30th May 1884      | Mw 7.3 |
| 30th May 1885      | Mw 7.0 |
| 4th April 1905     | Mw 8.0 |
| 22nd June 1945     | Mw 6.5 |
| 2nd September 1963 | Mw 5.3 |
| 20th February 1967 | Mw 5.5 |
| 3rd September 1972 | Mw 6.2 |
| 16th January 1973  | Mw 6.5 |
| 23rd August 1980   | Mw 5.4 |
| 8th October 2005   | Mw 7.6 |
|                    |        |

North Kashmir and South Kashmir districts lie in Zone V.

Poonch, Reasi, Udhampur, Jammu, Kathua, Leh, Ladakh and Tribal Territory districts lie in Zone IV.

A major portion of districts in Jammu and Kashmir falls under seismic V zone. Regions in the following districts such as

Anantnag, Budgam, Bandipora, Baramulla, Ganderbal, Kishtwar, Kulgam, Kupwara, Pulwama, Ramban, Shopian and Srinagar districts occupy seismic V area and the remaining under seismic IV zone. Since the earthquake database in India is still incomplete, especially with regards to earthquakes prior to the historical period (before 1800 A.D.), these zones offer a rough guide of the earthquake hazard in any particular region and need to be regularly updated.

A major earthquake struck the India-Pakistan border on the morning of 8 October 2005. It had a magnitude of Mw 7.6 and was felt strongly in much of Pakistan, northern India and eastern Afghanistan. The earthquake resulted in more than 80,000 deaths in northern Pakistan and adjoining parts of Jammu & Kashmir, India and is by far one of the deadliest in the subcontinent.

As per official records of the Ministry of Home Affairs, 385 male and 334 female

Population died in the earthquake that struck the state, contributing to 62.1% share to total deaths due to the natural hazards in the country in the year 2005. The tremors that struck the state in the following December recorded a magnitude of Mw 6.8 and had resulted in damage to lot of houses and buildings.

### **Disaster Management Objectives**

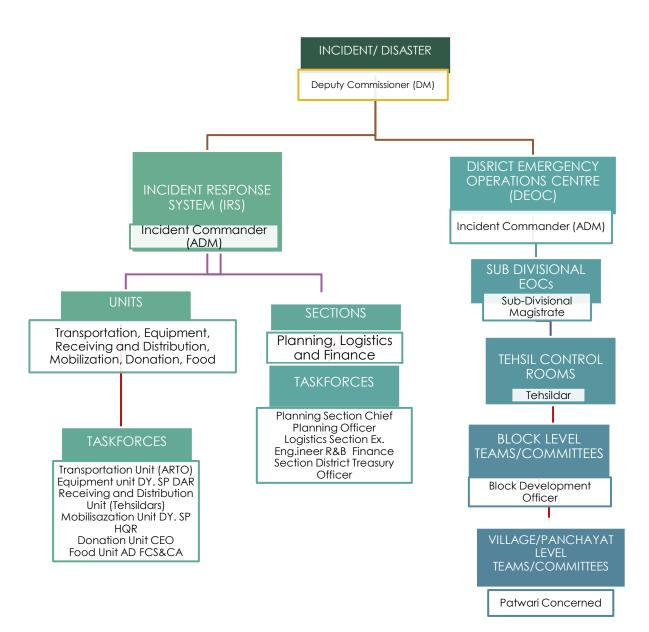
- To build capacities and promote effective institutional mechanisms for mainstreaming Disaster Risk Reduction.
- To promote community-based disaster Risk Reduction to reduce vulnerabilities and effective responses through awareness-generation and capacity-building.
- To develop mechanism for an effective, well coordinated and timely response system.
- > To establish a framework for post-disaster recovery and reconstruction.

\*\*\*\*

## **INSTITUTIONAL MECHANISM**

The Revenue department of the district would be the Nodal Department for disaster response which includes the coordination with Rescue, Relief and Rehabilitation. All other concerned line departments will extend their full cooperation in all the matters pertaining to disaster response. The EOCs, ERC and other Control Rooms at the district level will be activated with full strength.

The institutional framework proposed for facilitating disaster response is given below



**DISTRICT DISASTER MANAGEMENT AUTHORITY AND OTHER COMMITTEES:-**

The District Disaster Management Authority is in place, as per SRO 138 dated: 23.04.2007. However, it has been reframed vide SRO-225 dated 29.05.2017 of Disaster Management, Relief, Rehabilitation & Reconstruction Department, J&K and the same has been reflected in the updated District Disaster Management Plan.

In addition to the District Disaster Management Committees, Block Level as well as Village/Panchayat Level Committees has also been put in place.

#### DISTRICT DISASTER MANAGEMENT AUTHORITY

| I.    | Deputy Commissioner                            | Chairperson         |
|-------|--|---------------------|
| II.   | Additional Deputy Commissioner                 | Member/CEO          |
| III.  | Superintendent of Police                       | Member              |
| IV.   | Chief Medical Officer                          | Member              |
| V.    | Executive Engineers of                         | Members             |
|       | R&B, PHE, IFC, EM&RE, MED                      |                     |
| VI.   | Assistant Director FCS&CA                      | Member              |
| VII.  | Deputy Director Fire & Emergency Services      | Member              |
| VIII. | District Disaster Management Officer (HQA to D | C) Member Secretary |
| IX.   | Executive Officer Municipal Committee          | Member              |
| Х.    | In-charge SDRF Component                       | Member              |
|       |  |                     |

#### TEHSIL LEVEL DISASTER MANAGEMENT COMMITTEE

| 1  | Tehsildar                         | Convenor |
|----|-----------------------------------|----------|
| 2. | Block Medical Officer             | Member   |
| 3. | Child Development Project Officer | Member   |
| 4. | I/C Police Station                | Member   |
| 5. | I/C SDRF Component                | Member   |
| 6. | Tehsil Supply Officer             | Member   |
| 7. | Jr. Engineer R&B/PDD/RDD/I&FC/PHE | Member   |
| 8. | Municipal Ward Officer            | Member   |
| 9. | Concerned Auqaf President         | Member   |

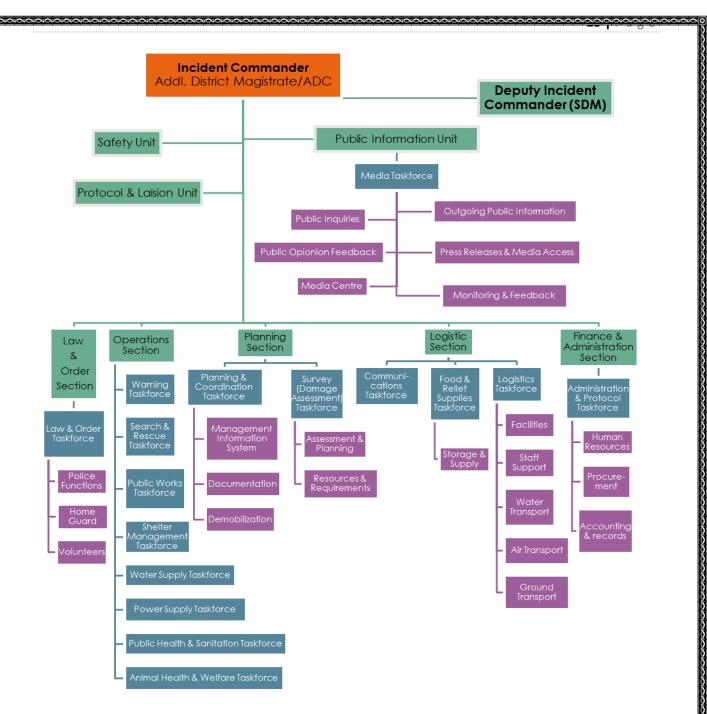
#### VILLAGE LEVEL DISASTER MANAGEMENT COMMITTEE

| 1. | Patwari Concerned         | Convenor |
|----|---------------------------|----------|
| 2. | Panchayat Secretary (VLW) | Member   |

|    |  | 1      |
|----|--|--------|
| 3. | Supervisor Child Care Development      | Member |
| 4. | Lumberdar                              | Member |
| 5. | Chowkidar                              | Member |
| 6. | AASHA Worker                           | Member |
| 7. | Head of Auqaf /Mohalla Committee, etc. | Member |
| 8. | Community Volunteers                   | Member |
| 9. | Local NGO                              | Member |

#### **INCIDENT RESPONSE SYSTEM (IRS)**

For immediate and effective disaster response, Incident Response System for the District has been prepared, in line with the State as well as National Disaster Management Plans and the same has been incorporated in the updated version of District Disaster Management Plan. District Administration has identified 16 expected Taskforces for key Response Operation functions, each headed by an Officer In-charge and supported by other concerned members/organizations, as under:-



#### **PREPAREDNESS MEASURES**

#### **ACTIVATION OF DISTRICT EMERGENCY OPERATION CENTRE (DEOC)**

The Emergency Operation Centre is operational in the Mini-Secretariat cum D C Office Kulgam manned by the Officials of Relief Section of D C Office under the

Administrative control of Addl. Deputy Commissioner (CEO, DDMA) Kulgam. Moreover joint control room of police and civil administration has been established.

The people can approach the District Emergency Operation Centre (DEOC) on the below mentioned contact numbers during exigencies.

| Name                        | Contact Number      |  |
|-----------------------------|---------------------|--|
| (D.E.O.C) D C Office Kulgam | 01931-260500/260380 |  |
| Majid Ayoub                 | 7006562910          |  |
| Mohd Aslam Dar              | 7780912197          |  |

#### EMERGENCY OPERATION TASK FORCES

The District administration of Kulgam has identified 16 expected Taskforces for key response operation functions that are described below. Each Taskforce is led by one organization and supported by other organizations. The composition of the Taskforces is given:

|   | -          |                |               |                    |               |
|---|------------|----------------|---------------|--------------------|---------------|
| S | Taskforce  | Operations     | Nodal Officer | Supporting         | IRS Section/  |
| Ν |            |                |               | Members/           | Unit          |
| 0 |            |                |               | Organizations      |               |
|   | Planning   | Coordinate     | District      | Deputy Director    | Planning      |
|   | &Coordinat | early warning, | Collector/ DM | Planning,          |               |
|   | ion        | Response &     |               | Assistant Director |               |
|   |            | Recovery       |               | Planning,          |               |
|   |            | Operations     |               | Additional         |               |
|   |            |                |               | Superintendent of  |               |
|   |            |                |               | Police             |               |
|   | Administr  | Support        | Additional    | Assistant          | Finance &     |
|   | ation &    | Disaster       | District      | Commissioner       | Administratio |
|   | Protocol   | Operations by  | Development   | Development,       | n             |
|   |            | efficiently    | Commissioner  | Accounts Officer   |               |
|   |            | completing the |               | DRDA, Additional   |               |
|   |            | paper work and |               | Superintendent of  |               |
|   |            | other          |               | Police             |               |
|   |            | Administrative |               |                    |               |
|   |            | tasks needed   |               |                    |               |

|   | to ensure<br>effective and   |  |   |             |
|---|--|--|---|-------------|
|   | timely relief assistance   |  |   |             |
| Warning   | Collection and<br>dissemination<br>of warnings of<br>potential<br>disasters                                      | Deputy                                 | District<br>Information<br>Officer, Executive<br>Engineer<br>Irrigation & Flood<br>Control, Police<br>Control Room. | Operations  |
| Law &<br>Order                                      | Assure the<br>execution of<br>all laws and<br>maintenance<br>of order in the<br>area affected<br>by the incident |  | Assistant<br>Commissioner<br>Revenue (ADM),<br>Dy. SP SDRF  | Law & Order |
| Search &<br>Rescue<br>(including<br>Evacuation<br>) |  | Dy. SP SDRF                            | Deputy Director<br>Fire & Emergency<br>Services, Deputy<br>Superintendent of<br>Police (DAR)                        | Operations  |
| Public<br>Works                                     | Providethepersonnelandresourcesineededneededtosupportlocaleffortstoreestablishnormally                           | Superintending<br>Engineer PW<br>(R&B) | Executive<br>Engineer,<br>Assistant<br>Executive<br>Engineer /Jr.<br>Engineers<br>(concerned)                       | Operations  |

Ô×

|                                    | operating<br>infrastructure  |                            |  |            |
|------------------------------------|--|----------------------------|--|------------|
| Water<br>Supply                    | Assure the provision of sufficient portable water for human and animal consumption (priority), and water for industrial and agricultural uses as appropriate | Executive<br>Engineer PHE  | Assistant<br>Executive<br>Engineer, PHE<br>Chief Medical<br>Officer,<br>Assistant<br>Engineer /Jr.<br>Engineers<br>(concerned) | Operations |
| Food and<br>Relief<br>Supplies     | Assure the provision of basic food and other relief needs in the affected communities  |                            | Concerned Tehsil<br>Supply Officers,<br>District Red Cross<br>Society  | Logistics  |
| Power<br>Supply                    | Providetheresourcestoreestablishnormalpowersuppliesandsystemsinaffectedcommunities   | Executive<br>Engineer, PDD | Assistant<br>Executive<br>Engineer,<br>Assistant<br>Engineer /Jr.<br>Engineers<br>(concerned)                                  | Operations |
| Public<br>Health and<br>Sanitation | Provide<br>personnel and<br>resources to<br>address  | Chief Medical<br>Officer   | Community<br>Health Officer,<br>Block Medical<br>Officers,   | Operations |

Ô×

|            | pressing        |               | Executive Officers |            |
|------------|-----------------|---------------|--------------------|------------|
|            | public health   |               | of Municipal       |            |
|            | problems and    |               | Committees         |            |
|            | re-establish    |               |                    |            |
|            | normal health   |               |                    |            |
|            | care systems    |               |                    |            |
| Animal     | Provision of    | Chief Animal  | Sheep Husbandry    | Operations |
| Health and | health and      | Husbandry     | Officers,          |            |
| Welfare    | other care to   | Officer       | Veterinary         |            |
|            | animals         |               | Assistant          |            |
|            | affected by a   |               | Surgeons           |            |
|            | disaster        |               | (concerned)        |            |
| Shelter    | Provide         | Executive     | Assistant          | Operations |
| Manageme   | materials and   | Engineer, R&B | Executive          |            |
| nt         | supplies to     |               | Engineer (R&B)     |            |
|            | ensure          |               | Assistant          |            |
|            | temporary       |               | Engineer /Jr.      |            |
|            | shelter for     |               | Engineers          |            |
|            | disaster-       |               | (concerned)/       |            |
|            | affected        |               | Block              |            |
|            | population      |               | Development        |            |
|            |                 |               | Officers/ Chief    |            |
|            |                 |               | Education Officer  |            |
| Logistics  | Provide Air,    | Additional    | Assistant          | Logistics  |
|            | water and       | Deputy        | Regional           |            |
|            | Land transport  | Commissioner  | Transport Officer, |            |
|            | for evacuation  |               | MVD Inspectors,    |            |
|            | and for the     |               |                    |            |
|            | storage and     |               |                    |            |
|            | delivery of     |               |                    |            |
|            | relief supplies |               |                    |            |
|            | in coordination |               |                    |            |
|            | with other      |               |                    |            |
|            | Taskforces      |               |                    |            |
|            | and competent   |               |                    |            |

Ô

|          | authorities      |              |                     |          |
|----------|------------------|--------------|---------------------|----------|
| Survey   | Collection and   | Additional   | Infrastructure:     | Planning |
| (Damage  | analysis of      | District     | Assistant           |          |
| Assessme | data on the      | Development  | Executive           |          |
| nt)      | impact of        | Commissioner | Engineer (R&B)      |          |
|          | disaster,        |              | /Jr. Engineers      |          |
|          | develop          |              | R&B (concerned),    |          |
|          | estimates of     |              | Tehsildars          |          |
|          | resources        |              | Crops:-             |          |
|          | needed and       |              | Chief Agriculture   |          |
|          | relief plans,    |              | Officer, Chief      |          |
|          | and compiling    |              | Horticulture        |          |
|          | reports on the   |              | Officer,            |          |
|          | disaster as      |              | Tehsildars          |          |
|          | required for     |              | Forest:-            |          |
|          | District and     |              | Divisional Forest   |          |
|          | State            |              | Officer, Range      |          |
|          | authorities and  |              | Officers            |          |
|          | other parties    |              | Human/ Animals:-    |          |
|          | as appropriate   |              | Chief Medical       |          |
|          |                  |              | Officer, Chief      |          |
|          |                  |              | Animal              |          |
|          |                  |              | Husbandry           |          |
|          |                  |              | Officer,            |          |
|          |                  |              | District Sheep      |          |
|          |                  |              | Husbandry           |          |
|          |                  |              | Officer, Veterinary |          |
|          |                  |              | Assistant           |          |
|          |                  |              | Surgeons            |          |
| Communi- | Coordinate       | Additional   | District            | Logistic |
| cations  | and assure       | District     | Information         |          |
|          | operation of all | Development  | Officer, District   |          |
|          | communicatio     | Commissioner | Informatics         |          |
|          | n systems        |              | Officer, Dy. SP     |          |
|          | (e.g; Radio,     |              | Telecom, Officers   |          |

Ô

|             | TV,             |             | of Cellular        |             |
|-------------|-----------------|-------------|--------------------|-------------|
|             | Telephones,     |             | Companies          |             |
|             | Wireless)       |             | BSNL, Airtel, Jio, |             |
|             | required to     |             | etc                |             |
|             | support early   |             |                    |             |
|             | warning or      |             |                    |             |
|             | post disaster   |             |                    |             |
|             | operations      |             |                    |             |
| Media       | Provide liaison | District    | NGOs, Local        | Public      |
| (Public     | with and        | Information | Media              | Information |
| Information | assistance to   | Officer     | Organizations,     |             |
| )           | print and       |             | Journalists        |             |
|             | electronic      |             |                    |             |
|             | media on early  |             |                    |             |
|             | warning and     |             |                    |             |
|             | post-disaster   |             |                    |             |
|             | reporting       |             |                    |             |
|             | concerning the  |             |                    |             |
|             | disaster        |             |                    |             |

## Taskforce Control Rooms

Individual Taskforce shall activate & operate their respective control rooms in their offices, manned by a competent person, who is proficient in communication and technically capable of coordinating with District Control Room, EOC, ERC, Tehsil /Block Level Control Room and mobilize requisite resources to the disaster site.

## Facilities at Taskforce Control Rooms

The following facilities should be maintained inside TFCR:

Telephones.

Facsimile.

Satellite Phone.

Hand held Radios/Base Stations.

Marker Board.

A copy of each Disaster Management Plan and Taskforce Action Plan.

Other relevant documents, if any.

All the Taskforce leaders shall act as per the devised SoPs mentioned in the District Disaster Management Plan in case of any disaster.

#### **AVAILABILITY OF RESOURCES IN THE DISTRICT**

The primary focus is to enable the decision makers to find solutions on availability of equipment and human resources required to combat any emergency situation. A District Disaster Resource Network has to be established to collect, compile and update information on resources available and integrate with the GIS – based state resource network for timely use. The different agencies involved at the time of (i) collection and compilation, (ii) creating GIS based network and access, (iii) maintaining and updating the network needs to be identified.

The stakeholders as identified includes the Fire and Emergency Services Department, Civil Defense (SDRF), Para Military Forces, Traffic Police, Forest Department, Police, Irrigation & Flood Control Department, Power Development Department, Agriculture Department, Horticulture Department, Food Civil Supplies & Consumer Affairs Department, Veterinary Department, Animal Husbandry Department, Health Department, Education Department, Social Welfare, Red Cross, Sub-Divisional Magistrates, Block Development Officers, NGOs. The availability of resources should be regularly monitored and updated on IDRN Website to combat any emergency situation in the District. Information in the database will enable stakeholders in DRR to assess the level of preparedness for specific hazards.

#### **DETAILS OF RESOURCES AVAILABLE IN DISRICT**

The primary focus is to enable the decision makers to find solutions on availability of equipment and human resources required to combat any emergency situation. A District Disaster Resource Network has to be established to collect, compile and update information on resources available and integrate with the GIS – based state resource network for timely use. The different agencies involved at the time of (i) collection and compilation, (ii) creating GIS based network and access, (iii) maintaining and updating the network needs to be identified.

| · ···································· |                      |  |  |  |  |
|--|----------------------|--|--|--|--|
| Resource                               | Resources/equipments |  |  |  |  |

Table5.1Resource availability

Mapping

Pneumatic lifting bags, Hydraulic spider, Hydraulic cutter, E/C bags, Snow ploughs, Snow cats, Snow cutter, Diesel Road Roller, Air compressor, Tandem Roller, Soil compacker, Extension ladder, Lifebuoy tube, Shovel, Spade, Pick axe, Hammer, Crowbar, Lighting tower, Rubber gloves, Search light,

|                 | Breathing apparatus, Ropes Door           |  |  |
|-----------------|---|--|--|
|                 | Breaker, Petrol Chainsaw, Fire Beater,    |  |  |
|                 | PRT, Ceiling hook, Flood light projector, |  |  |
|                 |   |  |  |
|                 | Canvas gloves, Carpenter saw, Rubb        |  |  |
|                 | boats, Life saving jackets, Ambulances,   |  |  |
|                 | Tractor, JCB Tipper, Loader.              |  |  |
| Human resources | Volunteers-300                            |  |  |
|                 | NGO-03                                    |  |  |
|                 | Education Department – 185                |  |  |
|                 | SDRF – 100                                |  |  |
|                 | Red Cross – 20                            |  |  |
|                 | Health – 1000                             |  |  |
|                 | Irrigation – 235                          |  |  |
|                 | Flood control – 30                        |  |  |
|                 | Flood Civil Supplies – 15                 |  |  |
|                 | Fire and Emergency services – 92          |  |  |
|                 | Mechanical – 32                           |  |  |
|                 | ARTO – 11                                 |  |  |
|                 | PDD - 325                                 |  |  |
|                 |   |  |  |

Table5.2 Resource Planning for Disaster Preparedness.

| Strategies | Task                         | Responsibility                  |  |
|------------|------------------------------|---------------------------------|--|
| Resource   | Identify available resources | Addl. Deputy Commissioner;      |  |
| Mapping    | viz. human, financial and    | Fire and Emergency Services,    |  |
|            | equipment for disaster       | Municipal Council/Committees,   |  |
|            | preparedness and response    | Civil Defence (SDRF);           |  |
|            | with                         | Para Military Forces;           |  |
|            | - Dist. Level                | Traffic Police;                 |  |
|            | - Tehsil level               | Forest Department;              |  |
|            | - Village level              | Police;                         |  |
|            | - Public sector              | Irrigation and Flood Control;   |  |
|            | - Private sector             | Power Development Department;   |  |
|            | - Community level            | Agriculture Department          |  |
|            | Identification of gaps of    | Horticulture Department;        |  |
|            | resources as per the need.   | Food, Civil Supplies & Consumer |  |

| <br>Delineate | processes | for     | Affairs;                     |
|---------------|-----------|---------|------------------------------|
| procurement   | •         | lacking | Veterinary Department;       |
| procurement   | U         | lacking |                              |
| resources.    |           |         | Animal Husbandry Department; |
|               |           |         | Health Department;           |
|               |           |         | Education Department;        |
|               |           |         | Social welfare;              |
|               |           |         | Red Cross;                   |
|               |           |         | SDM;                         |
|               |           |         | Block Development Officers;  |
|               |           |         | NGOs.                        |

The stakeholders as identified from above table includes the Fire and Emergency Services Department, Civil Defense (SDRF), Para Military Forces, Traffic Police, Forest Department, Police, Irrigation & Flood Control Department, Power Development Department, Agriculture Department, Horticulture Department, Food Civil Supplies & Consumer Affairs Department, Veterinary Department, Animal Husbandry Department, Health Department, Education Department, Social Welfare, Red Cross, Sub-Divisional Magistrates, Block Development Officers, NGOs. The availability of resources should be regularly monitored and updated on IDRN Website to combat any emergency situation in the District. Information in the database will enable stakeholders in DRR to assess the level of preparedness for specific hazards.

A detailed resource inventory of the District has been formulated and is available on the official website of District Kulgam and the same will be updated annually. Communication plan has been formulated separately.

### **EMERGENCY CONTACT NUMBERS**

| Designation | Name | Office Contact | Official  |  |
|-------------|------|----------------|-----------|--|
|             |      | No             | Residence |  |
|             |      |                | Νο        |  |

| District Collector      | Bilal Mohi ud din Bhat | 01931260500 |
|-------------------------|------------------------|-------------|
| (Responsible Officer)   |                        | 01931260499 |
| Additional Deputy       | Showkat Ahmad Rather   | 01931260416 |
| Commissioner            |                        |             |
| (Incident Commander)    |                        |             |
| Superintendent of       | Gurinderpal Singh      | 01931260253 |
| Police,                 |                        | 01931260160 |
| Assistant               | Imtiyazul Aziz         | 01931260386 |
| Commissioner            |                        |             |
| Revenue                 |                        |             |
| SDM Noorabad            | Umar Shafi Pandith     | 9419481000  |
| Ex. Engineer Flood      | Qudrat Ali             |             |
| Control                 |                        |             |
| Ex. Engineer Irrigation | Raj Kumar              |             |
| Ex. Engineer R&B        | Imtiyaz Ahmad          | 01931260049 |
| Chief Medical Officer   | Dr. Rafiq Ahmad        | 01931260388 |
| Ex. Engineer PDD        | Mohd Khalil Ahanger    | 9419171143  |
| Assistant               | Mohd Imran Khan        | 01931260188 |
| Commissioner            |                        |             |
| Development             |                        |             |
| AD FCS&CA               | Manzoor Ahmad          | 01931260120 |

### **FLOOD PREPARATION**

District Disaster Management Authority has framed and 09-member District Coordination Committee for Flood Risk Reduction Committee with District Development Commissioner as its Convener, as reproduced below.

| S  | Designation of the Officer | Assignment/Name/Contact No. of the Officer |
|----|----------------------------|--|
| No |                            |  |
| 01 | District Development       | Convener                                   |
|    | Commissioner Kulgam        | Mr. Bilal Mohi Ud din Bhat (IAS)           |
|    |                            | 01931-260499                               |

| -  |                                 |                           |
|----|---------------------------------|---------------------------|
| 02 | Additional District Development | Member                    |
|    | Commissioner Kulgam             | Mr. Riyaz Ahmad Sofi      |
|    |                                 | 01931-260536              |
| 03 | Superintendent of Police        | Member                    |
|    | Kulgam                          | Mr. Gurinder Pal Singh    |
|    |                                 | 01931-260253 / 7051510651 |
| 04 | Assistant Commissioner          | Member                    |
|    | Development Kulgam              | Mohammad Imran            |
| 05 | Chief Medical Officer Kulgam    | Member                    |
|    |                                 | Dr. Rafiq Ahmad           |
|    |                                 | 9419004035/01931-260388   |
| 06 | Executive Engineer, Irrigation  | Member Secretary          |
|    |                                 | Raj Kumar                 |
|    |                                 |                           |
| 07 | Executive Engineer, R&B         | Member                    |
|    | Division Kulgam                 | Imtiyaz Ahmad             |
|    |                                 | 01931-260049              |
| 08 | Executive Engineer,             | Member                    |
|    | Jal Shakti Division Kulgam      | Mr. Mushtaq Ahmad         |
|    |                                 | 01931-260390/ 9419843376  |
| 09 | Executive Engineer,             | Member                    |
|    | PMGSY Kulgam                    | Mr. Muzaffar Ahmad Bhat   |
|    |                                 |                           |

### TEHSIL LEVEL FLOOD COMMITTEES

After identifying the flood-prone areas through proper survey and vulnerability mapping, Magistrates have been designated for each Tehsil. The Officer In-charge shall have the responsibility of verifying and assessing the damages caused due to the flood and communicating the same to the higher authorities for immediate necessary action:-

| 1 | Tehsil | 1. Tehsildar | Kulgam | i.   | BVO, Kulgam |
|---|--------|--------------|--------|------|-------------|
|   | Kulgam | 2. Naib      |        | ii.  | SDAO Kulgam |
|   |        | Tehsildar    |        | iii. | HDO Kulgam  |
|   |        |              |        | iv.  | ZEO Kulgam. |
|   |        |              |        | v.   | SHO Kulgam  |

|   |                    |   |          | vi. CDPO ICDS Pahloo  |
|---|--------------------|---|----------|---|
| 2 | Tehsil Devsar      | 1. Tehsildar<br>2. Naib<br>Tehsildar                      | Devsar   | <ul> <li>i. BVO, Devsar</li> <li>ii. SDAO Devsar</li> <li>iii. HDO Devsar</li> <li>iv. ZEO Devsar</li> <li>v. SHO Devsar</li> <li>vi. CDPO ICDS Pahloo</li> </ul>           |
| 3 | Tehsil DH<br>Pora  | 1. Tehsildar<br>2. Naib<br>Tehsildar                      | DH Pora  | <ul> <li>i. BVO, DH Pora</li> <li>ii. SDAO DH Pora</li> <li>iii. HDO DH Pora</li> <li>iv. ZEO DH Pora</li> <li>v. SHO DH Pora</li> <li>vi. CDPO ICDS DH Pora</li> </ul>     |
| 4 | Tehsil Frisal      | <ol> <li>Tehsildar</li> <li>Naib<br/>Tehsildar</li> </ol> | Frisal   | <ul> <li>i. BVO Qaimoh</li> <li>ii. SDAO Qaimoh</li> <li>iii. HDO Qaimoh</li> <li>iv. ZEO Yaripora</li> <li>v. CDPO ICDS HS Bugh</li> <li>vi. Incharge PP Frisal</li> </ul> |
| 5 | Tehsil Pahloo      | 1. Tehsildar<br>2. Naib<br>Tehsildar                      | Pahloo   | <ul> <li>i. BDO Pahloo</li> <li>ii. BVO Kulgam</li> <li>iii. SDAO Kulgam</li> <li>iv. ZEO Devsar</li> <li>v. SHO Devsar</li> <li>vi. CDPO ICDS Pahloo</li> </ul>            |
| 6 | Tehsil<br>Yaripora | 1. Tehsildar<br>2. Naib<br>Tehsildar                      | Yaripora | <ul> <li>i. BVO Yaripora</li> <li>ii. SDAO Qaimoh</li> <li>iii. ZEO Yaripora</li> <li>iv. HDO Yaripora</li> <li>v. SHO Yaripora</li> <li>vi. CDPO ICDS HS Bugh</li> </ul>   |

Ô

~~~~

| 7 | Tehsil | 1. | Tehsildar | Qaimoh | i.   | BVO Qaimoh  |
|---|--------|----|-----------|--------|------|-------------|
|   | Qaimoh | 2. | Naib      |        | ii.  | SDAO Qaimoh |
|   |        |    | Tehsildar |        | iii. | HDO Qaimoh  |
|   |        |    |           |        | iv.  | BDO Qaimoh  |
|   |        |    |           |        | v.   | ZEO Qaimoh  |
|   |        |    |           |        | vi.  | SHO Qaimoh  |

Flood control Subdivision Kulgam has identified 31 Location/ villages which are most affected / submerged during the floods in District Kulgam.

| 1  | Bathipora (Partly)  | 02 | Largoo (Partly) | 03 | DH Pora (Partly)     |
|----|---------------------|----|-----------------|----|----------------------|
| 04 | Laisoo              | 05 | Ashthal         | 06 | Chehllan (Partly)    |
| 07 | Chatabal            | 08 | Guddar          | 09 | Kutabal              |
| 10 | Arrigatnoo          | 11 | Ponipora        | 12 | Kulgam Town (Partly) |
| 13 | Adpora              | 14 | Zangalpora      | 15 | Tankipora            |
| 16 | Kelamgund           | 17 | Nowpora         | 18 | Lassipora            |
| 19 | Thokerpora          | 20 | Gofbal/Qaimoh   | 21 | Khudwani             |
| 22 | Rahpora             | 23 | Tachloo         | 24 | Bad Tachloo          |
| 25 | Redwani bala/Payeen | 26 | Wanpora         | 27 | Tengjan (Partly)     |
| 28 | Damidullah (Partly) | 29 | Kujar (Partly)  | 30 | Batapora             |
| 31 | Nowbal              |    |                 |    |                      |
|    |                     |    |                 |    |                      |

Flood Control Division Kulgam has identified 63 vulnerable locations in the District which are prone to floods, as experienced during the deluge of September 2014, as under

| 1 | Khrewan           | 22 | Laisoo          | 43 | Redwani-Bala          |
|---|-------------------|----|-----------------|----|-----------------------|
| 2 | Larm Ganjipora    | 23 | Rangrez Pora    | 44 | Redwani-Payeen        |
| 3 | Khudwani          | 24 | Kharpor Nowpora | 45 | Damidullah-Tanjjen    |
| 4 | Wanigund          | 25 | Chanpora        | 46 | Nowbal                |
| 5 | Thokerpora Qaimoh | 26 | Chanagam        | 47 | Yaripora              |
| 6 | Akhran            | 27 | Gandbal         | 48 | Shirpora              |
| 7 | Pati- Akhran      | 28 | Batpora         | 49 | Sheikh Mohalla Kulgam |
| 8 | Agroo             | 29 | Kalipora        | 50 | Kujar Partly          |
| 9 | Nowpora Akhran    | 30 | Hawora          | 51 | Kaladrung             |

| 10 | Zangalpora     | 31 | Qaimoh          | 52               | Ghat         |
|----|----------------|----|-----------------|------------------|--------------|
| 11 | Chattabal      | 32 | Guffbal         | 53               | Baghi Sakloo |
| 12 | Aadpora        | 33 | Khrewan Chadder | 54               | Nehama       |
| 13 | Kantchowa      | 34 | Hanjipora       | lanjipora 55 Boh |              |
| 14 | Mah            | 35 | Babapora        | 56               | Chimmer      |
| 15 | Bata-Tachlo    | 36 | Berigam         | 57               | Ahmadabad    |
| 16 | Kujar          | 37 | Panipora        | 58               | Ladgoo       |
| 17 | Vedow-Mishpora | 38 | Arigutno        | 59               | HS Bugh      |
| 18 | Wanpora        | 39 | Chumbgund       | 60               | Matibugh     |
| 19 | Rahpora        | 40 | Mirhama         | 61               | Turigam      |
| 20 | Bagh I Wanpoh  | 41 | Checkpora       | 62               | Bun Parigam  |
| 21 | Kilam Gund     | 42 | Ashmuji         | 63               | Bozgam       |
|    |                |    |                 |                  |              |

#### **BEATS FORMATION AND DUTY CHART**

To minimize the impact of floods and ensure the rescue and relief during the floods, the engineering wing of the District Kulgam has divided the River Veshav in Sectors/Beats and for each Sector/Beat the Officers/Officials have been deployed.

Once the Flood Alarm is sounded the Beat Officers along with the Staff shall report in the respective beats.

## SECTORS/ BEATS OF FLOOD ZONAL COMMITTEE

Sector A Veshow Nallah Left Side Sector B Veshow Right Side Sector C Vethvethroo / Sandran

|             | A - 1                                                                                                                              |                                                               |                                                                                                                                                             |                                                          | B - 1                     |                 |                                                                                                                                  |   | C - 1                                                                                                                                                                                                                                                                                |
|-------------|------------------------------------------------------------------------------------------------------------------------------------|---------------------------------------------------------------|-------------------------------------------------------------------------------------------------------------------------------------------------------------|----------------------------------------------------------|---------------------------|-----------------|----------------------------------------------------------------------------------------------------------------------------------|---|--------------------------------------------------------------------------------------------------------------------------------------------------------------------------------------------------------------------------------------------------------------------------------------|
|             | A - 2<br>A - 3                                                                                                                     |                                                               |                                                                                                                                                             |                                                          | B - 2<br>B - 3            |                 |                                                                                                                                  | ( | C - 2                                                                                                                                                                                                                                                                                |
|             |                                                                                                                                    |                                                               |                                                                                                                                                             |                                                          | Sector-                   | A               |                                                                                                                                  |   |                                                                                                                                                                                                                                                                                      |
| S<br>N<br>o | VILLAGE<br>S                                                                                                                       | ARE<br>COV                                                    | AS<br>'ERED                                                                                                                                                 |                                                          | Porar<br>Elter<br>Se      | Respo<br>Office | onsible<br>r                                                                                                                     |   | DLES/<br>ESPONSIBILITIES                                                                                                                                                                                                                                                             |
|             |                                                                                                                                    |                                                               |                                                                                                                                                             |                                                          | BEAT A                    | -1              |                                                                                                                                  | _ |                                                                                                                                                                                                                                                                                      |
|             | Nehama,<br>Largoo<br>Adijen-<br>Devsar,<br>Mirhama<br>Narsing<br>pora<br>Chehlan,<br>Chattabal,<br>Ponipora,<br>Kulgam,<br>Brazloo | dw<br>alo<br>em<br>of<br>Na<br>Bri<br>Bri<br>Bri<br>Un<br>Flo | villages<br>relling<br>ong the left<br>abankment<br>Veshow<br>Ilah D/S<br>hama<br>dge to U/s<br>azloo<br>dge.<br>te: Less<br>nerable to<br>ood<br>zard/Risk | BDO<br>Pomb<br>Govt I<br>Schoo<br>Gopal<br>Govt 0<br>HSS | ay<br>High<br>bl<br>pora. |                 | Tehsild<br>ar<br>Kulga<br>m.<br>Asstt.<br>Ex.<br>Engine<br>er PHE<br>Sub-<br>Divisio<br>n<br>Kulga<br>m.<br>S.H.O<br>Kulga<br>m. |   | To evacuate<br>disaster hit people<br>to the identified<br>Temporary Shelter<br>House through the<br>safest possible<br>Route.<br>Arrange proper<br>transport Facilities.<br>Arrange facilities<br>like First Aid, Pure<br>drinking Water,<br>Food etc. for the<br>evacuated people. |
|             |                                                                                                                                    |                                                               |                                                                                                                                                             |                                                          | BEAT A                    | -2              |                                                                                                                                  |   |                                                                                                                                                                                                                                                                                      |

| 2 |                                 |                                           |                      |    |                 |          |                                                                                                                                         |
|---|---------------------------------|-------------------------------------------|----------------------|----|-----------------|----------|-----------------------------------------------------------------------------------------------------------------------------------------|
| 2 | Kantcho                         | All villages                              | Govt. Middle         | *  | Tehsild         | ✓        | To evacuate                                                                                                                             |
| • | wa                              | dwelling along                            | School               |    | ar              |          | disaster hit people                                                                                                                     |
|   | Ashmuji,                        |                                           | Bongam               |    | Kulgam          |          | to the identified                                                                                                                       |
|   | Mah,                            | embankment                                | Kulgam               |    | •               |          | Temporary Shelter                                                                                                                       |
|   | Khrewan                         | of Veshaw                                 |                      | *  | Asstt.          |          | House through the                                                                                                                       |
|   | ,<br>Ocimeh                     | Nallah D/S<br>Brazloo                     | Govt. High<br>School |    | Ex.             |          | safest possible                                                                                                                         |
|   | Qaimoh,<br>Thokerp              | Bridge to                                 | Chadder,             |    | Engine          |          | Route.                                                                                                                                  |
|   | ora,                            | Khudwani.                                 |                      |    | er PHE          | ✓        | Arrange proper                                                                                                                          |
|   | Khudwan                         |                                           | GMS & GHS            |    | Sub-            |          | transport Facilities.                                                                                                                   |
|   | i                               |                                           | T.N pora             |    | Division        | ~        | Arrange facilities                                                                                                                      |
|   |                                 |                                           |                      |    | Kulgam          |          | like First Aid, Pure                                                                                                                    |
|   |                                 |                                           |                      |    |                 |          | drinking Water,                                                                                                                         |
|   |                                 |                                           |                      | *  | S.H.O           |          | Food etc. for the                                                                                                                       |
|   |                                 |                                           |                      |    | Kulgam          |          | evacuated people                                                                                                                        |
|   |                                 |                                           |                      |    |                 |          |                                                                                                                                         |
|   |                                 |                                           |                      |    |                 |          |                                                                                                                                         |
|   |                                 |                                           | BEAT A               | Ŭ. |                 |          |                                                                                                                                         |
| 3 | Redwani                         | All villages                              | GMS                  | *  | Tehsild         | <b>√</b> | To evacuate                                                                                                                             |
| • | payeen,                         | residing along                            | Tulinowpora.         |    | ar              |          | disaster hit people                                                                                                                     |
|   | Bot                             | the left                                  | Govt. High           |    | Qaimoh          |          | to the identified                                                                                                                       |
|   | Tachloo,<br>Wanpora             | embankment<br>of Nallah                   | School<br>Chadder    |    |                 |          | Temporary Shelter                                                                                                                       |
|   | wanpora                         |                                           |                      | *  | B.D.O           |          | House through the                                                                                                                       |
|   |                                 |                                           | Govt. Middle         |    |                 |          |                                                                                                                                         |
|   | ,<br>Redwani                    | Veshaw D/S<br>Khudwani to                 |                      |    | Qaimoh          |          | safest possible                                                                                                                         |
|   | ,<br>Redwani<br>Bala,           | Vesnaw D/S<br>Khudwani to<br>Naina Sangam | School               |    | Qaimoh          |          | safest possible<br>Route.                                                                                                               |
|   |                                 | Khudwani to                               |                      |    | •               | ✓        | -                                                                                                                                       |
|   | Bala,                           | Khudwani to                               | School               | *  | Qaimoh<br>S.H.O | ~        | Route.                                                                                                                                  |
|   | Bala,<br>Ghat,                  | Khudwani to                               | School               | *  | •               | ✓<br>✓   | Route.<br>Arrange proper                                                                                                                |
|   | Bala,<br>Ghat,<br>Wanigun       | Khudwani to                               | School               | *  | S.H.O           | *        | Route.<br>Arrange proper<br>transport Facilities.                                                                                       |
|   | Bala,<br>Ghat,<br>Wanigun<br>d, | Khudwani to                               | School               | *  | S.H.O           | *        | Route.<br>Arrange proper<br>transport Facilities.<br>Arrange facilities                                                                 |
|   | Bala,<br>Ghat,<br>Wanigun<br>d, | Khudwani to                               | School               | *  | S.H.O           | √<br>√   | Route.<br>Arrange proper<br>transport Facilities.<br>Arrange facilities<br>like First Aid, Pure                                         |
|   | Bala,<br>Ghat,<br>Wanigun<br>d, | Khudwani to                               | School               | *  | S.H.O           | ✓<br>✓   | Route.<br>Arrange proper<br>transport Facilities.<br>Arrange facilities<br>like First Aid, Pure<br>drinking Water,                      |
|   | Bala,<br>Ghat,<br>Wanigun<br>d, | Khudwani to                               | School               |    | S.H.O           | ✓<br>✓   | Route.<br>Arrange proper<br>transport Facilities.<br>Arrange facilities<br>like First Aid, Pure<br>drinking Water,<br>Food etc. for the |

| S. | NO. OF                                                                                                      | AREAS                                                                                                                                                                                | TEMPORAR                                                                                                                                                | Responsible                                                   | ROLES/RESPONSIBI                                                                                                                                                                                                                                                                                                                                    |
|----|-------------------------------------------------------------------------------------------------------------|--------------------------------------------------------------------------------------------------------------------------------------------------------------------------------------|---------------------------------------------------------------------------------------------------------------------------------------------------------|---------------------------------------------------------------|-----------------------------------------------------------------------------------------------------------------------------------------------------------------------------------------------------------------------------------------------------------------------------------------------------------------------------------------------------|
| Ν  | VILLAG                                                                                                      | COVERED                                                                                                                                                                              | Y SHELTER                                                                                                                                               | Officer                                                       | LITIES                                                                                                                                                                                                                                                                                                                                              |
| 0  | ES                                                                                                          |                                                                                                                                                                                      | HOUSE                                                                                                                                                   |                                                               |                                                                                                                                                                                                                                                                                                                                                     |
| 4. | Laisoo,<br>Gudder<br>Ashthal<br>Arrigatn<br>oo<br>Chamgu<br>nd<br>Gassira<br>na<br>Pahloo<br>Zangalp<br>ora | All villages<br>residing along<br>Right<br>embankment<br>of Nallah<br>Veshaw D/S<br>Nehama<br>Bridge to<br>Brazullah<br>Bridge.<br>Note:<br>Maximum<br>Flood<br>Hazard/Risk<br>Areas | Govt Higher<br>Secondary<br>School HC<br>Gam<br>Govt Higher<br>Secondary<br>School DH<br>Pora<br>Govt. High<br>School<br>Pahloo<br>BDO Office<br>Pahloo | Tehsildar<br>Pahloo<br>& B.D.O<br>Pahloo<br>& S.H.O<br>Devsar | <ul> <li>To evacuate<br/>disaster hit people<br/>to the identified</li> <li>Temporary Shelter<br/>House through the<br/>safest possible</li> <li>Route.</li> <li>Arrange proper<br/>transport Facilities.</li> <li>Arrange facilities</li> <li>like First Aid, Pure<br/>drinking Water,</li> <li>Food etc. for the<br/>evacuated people.</li> </ul> |
|    |                                                                                                             |                                                                                                                                                                                      | BEAT B                                                                                                                                                  | -2                                                            |                                                                                                                                                                                                                                                                                                                                                     |

| 5. | Kelam       | All villages              | Govt. Degree  | *  | Tehsild | ✓ | To evacuate           |
|----|-------------|---------------------------|---------------|----|---------|---|-----------------------|
|    | Gund        | residing along            | College Kilam |    | ar      |   | disaster hit people   |
|    | Tankipor    | the right                 |               |    | Pahloo  |   | to the identified     |
|    | a           | embankment                |               | *  | B.D.O   |   | Temporary Shelter     |
|    | Nowpor      | of Veshaw                 |               |    | Devsar  |   | House through the     |
|    | a<br>Akhran | Nallah D/S<br>Brazullah   |               | *  | l/c     |   | safest possible       |
|    | Palpora     | Bridge to                 |               |    | Police  |   | Route.                |
|    | Lassipor    | Khudwani.                 |               |    | post    | ~ | Arrange proper        |
|    | a           |                           |               |    | Mirbaza |   | transport Facilities. |
|    | BaghiSe     |                           |               |    | r       | ~ | Arrange facilities    |
|    | klo         |                           |               |    |         |   | like First Aid, Pure  |
|    |             |                           |               |    |         |   | drinking Water,       |
|    |             |                           |               |    |         |   | Food etc. for the     |
|    |             |                           |               |    |         |   | evacuated people.     |
| 6. |             | All villages              | Govt. High    | *  | Tehsild | ✓ | To evacuate           |
|    |             | residing along            | School        |    | ar      |   | disaster hit people   |
|    |             | the right                 | Chadder       |    | Qaimoh  |   | to the identified     |
|    |             | embankment                |               |    |         |   | Temporary Shelter     |
|    |             | of Nallah                 |               | *  | B.D.O   |   | House through the     |
|    |             | Veshaw D/S<br>Khudwani to |               |    | Qaimoh  |   | safest possible       |
|    |             | Nayna                     |               |    | •       |   | Route.                |
|    |             | Sangam.                   |               |    |         | ✓ | Arrange proper        |
|    |             |                           |               | *  | S.H.O   |   | transport Facilities. |
|    |             |                           |               |    | Qaimoh  | ✓ | Arrange facilities    |
|    |             |                           |               |    | •       |   | like First Aid, Pure  |
|    |             |                           |               |    |         |   | drinking Water,       |
|    |             |                           |               |    |         |   | Food etc. for the     |
|    |             |                           |               |    |         |   | evacuated people.     |
|    |             |                           | SECTOR        |    |         |   |                       |
|    |             |                           | BEAT C        | -1 |         |   |                       |

| S. | NO. OF                                            | AREAS                                                                                   | TEMPORAR                          | Responsible | ROLES/RESPONSIBI                                                                                                                                                                                                                                                               |
|----|---------------------------------------------------|-----------------------------------------------------------------------------------------|-----------------------------------|-------------|--------------------------------------------------------------------------------------------------------------------------------------------------------------------------------------------------------------------------------------------------------------------------------|
| Ν  | VILLAG                                            | COVERED                                                                                 | Y SHELTER                         | Officer     | LITIES                                                                                                                                                                                                                                                                         |
| ο  | ES                                                |                                                                                         | HOUSE                             |             |                                                                                                                                                                                                                                                                                |
| 7. | Chowga<br>m<br>Berigam<br>, Agroo,<br>Maniga<br>m | All villages<br>residing along<br>the<br>Vethvethroo<br>from<br>Mondhole to<br>Sakloo   | Govt. High<br>School<br>Hablish   | *           | <ul> <li>To evacuate<br/>disaster hit people<br/>to the identified</li> <li>Temporary Shelter<br/>House through the<br/>safest possible</li> <li>Route.</li> <li>Arrange proper<br/>transport Facilities.</li> <li>Arrange facilities</li> <li>like First Aid, Pure</li> </ul> |
|    |                                                   |                                                                                         |                                   |             | drinking Water,<br>Food etc. for the<br>evacuated people.                                                                                                                                                                                                                      |
|    | -                                                 |                                                                                         | BEAT C                            | -2          |                                                                                                                                                                                                                                                                                |
| 8. |                                                   | All villages<br>residing on<br>Sandran<br>Nallah Left<br>side D/s<br>Vessu to<br>Harnag | The said Rever<br>District Ananth |             | hin the jurisdiction of                                                                                                                                                                                                                                                        |

## **RESCUE, EVACUATION, AND RELIEF**

#### SEARCH AND RESCUE

The District Collector, in conjunction with local authorities will be responsible for the search & rescue operations in an affected region. In doing so, the Collector will be

guided by relevant disaster management plans and will be supported by Government Departments and local authorities.

#### SHELTER MANAGEMENT

Disaster situations typically result in an immediate need for shelter and protection against an incidence of any disaster. The concerned Government Departments and local authorities would provide temporary shelter, health and sanitation services to rescued victims in order to prevent an outbreak of diseases. All the Disaster Management Centers in the District shall be used as shelter sheds in case of exigencies. The concerned authorities shall make all the necessary arrangements for providing shelters to common masses and prepare a database of the sufferers with full particulars.

#### **DETAILS OF RESCUE SHELTER/HOMES**

Department of Education has identified the schools as Rescue shelter homes in case of any exigencies in the District and the heads of these Colleges/Hr. Secondary's/ High Schools, Middle Schools and Primary Schools shall act as Nodal Officers for overall arrangements/facilities like Bathroom, Latrine, Drinking water, Relief items, Blankets etc. Moreover Govt. Degree College DH Pora, Govt. Degree College Kilam. Government Degree College Kulgam, BDO Office Pahloo has also been identified as Rescue Shelter Homes.

| S.No | Name of  | Name of              | Location    | Longitude  | Latitude  |
|------|----------|----------------------|-------------|------------|-----------|
|      | the Zone | School/Rescue Centre |             |            |           |
| 1.   | Qaimoh   | MS Buchroo           | Buchroo     | 75.0166718 | 33.648234 |
| 2.   | Qaimoh   | GMS Buchroo          | Buchroo     |            |           |
| 3.   | Qaimoh   | MS Brazloo Jagir     | Brazloo     |            |           |
| 4.   | Qaimoh   | HS Chadder           | Chadder     |            |           |
| 5.   | Qaimoh   | HS Bhan              | Bhan        |            |           |
| 6.   | Qaimoh   | HS TN Pora           | TN Pora     |            |           |
| 7.   | Qaimoh   | MS TN Pora           | TN Pora     |            |           |
| 8.   | Qaimoh   | HS Khrewan           | Khrewan     |            |           |
| 9.   | Qaimoh   | MS Rampora           | Rampora     |            |           |
| 10.  | Qaimoh   | MS Mutalhama         | Mutalhama   |            |           |
| 11.  | Yaripora | GMS Rakhi Moman      | Rakhi Moman |            |           |
| 12.  | Yaripora | MS Sartajabad        | Shirpora    |            |           |
|      |          | Shirpora             |             |            |           |
| 13.  | Yaripora | MS Shirpora          | Shirpora    |            |           |

|     |          |                              |                       | <u></u> |
|-----|----------|------------------------------|-----------------------|---------|
| 14. | Yaripora | MS Peerbal Frisal            | Frisal                |         |
| 15. | Yaripora | GMS Frisal                   | Frisal                |         |
| 16. | Yaripora | MS Chingam                   | Chingam               |         |
| 17. | Yaripora | GMS Gundchahal               | Gundchahal            |         |
| 18. | Yaripora | MS Tengbal                   | Tengbal               |         |
| 19. | Yaripora | GMS Kaladrang                | Kaladrang             |         |
| 20. | Yaripora | MS Damidullah                | Damidullah            |         |
| 21. | Yaripora | Ms Mishipora                 | Mishipora             |         |
| 22. | Yaripora | PS Ikhrajpora Tengjen        | Tengjen               |         |
| 23. | Yaripora | PS Tengpora<br>Chanapora     | Chanapora<br>Chinigam |         |
| 24. | Yaripora | MS Parigam                   | Parigam               |         |
| 25. | Yaripora | PS Danjbal                   | Chinigam              |         |
| 26. | Yaripora | HSS Bugam                    | Bugam                 |         |
| 27. | Yaripora | HSS Yaripora                 | Yaripora              |         |
| 28. | Devsar   | HSS Devsar                   | Devsar                |         |
| 29. | Devsar   | HS Hablish                   | Hablish               |         |
| 30. | Devsar   | MS Waltengoo Nard            | Waltengoo             |         |
| 31. | Devsar   | MS Kanchloo                  | Waltengoo             |         |
| 32. | Devsar   | MS Oriel                     | Waltengoo             |         |
| 33. | Devsar   | MS Panjgam Nard              | Waltengoo             |         |
| 34. | Devsar   | MS Veddinag                  | Waltengoo             |         |
| 35. | Devsar   | Koli Mohalla Panjgam<br>Nard | Waltengoo             |         |
| 36. | Devsar   | MS Thatoo                    | Kund                  |         |
| 37. | Devsar   | PS Banipath                  | Waltengoo             |         |
| 38. | Devsar   | MS Kraloo                    | Kund                  |         |
| 39. | Devsar   | MS Batengoo                  | Kund                  |         |
| 40. | Devsar   | MS Zaidren                   | Kund                  |         |
| 41. | Devsar   | MS Mirasinalla               | Kund                  |         |
| 42. | Devsar   | PS Chaki Wazoo               | Kund                  |         |
| 43. | Devsar   | PS Bon Wazoo                 | Kund                  |         |
| 44. | Devsar   | MS Haqraden                  | Kund                  |         |
| 45. | Devsar   | MS Waripora                  | Kund                  |         |
| 46. | Devsar   | MS Kralcheck                 | Kund                  |         |
| 47. | Devsar   | MS Nawa                      | Kund                  |         |
| 48. | Devsar   | BMS Berrigam                 | Kund                  |         |
| 49. | Devsar   | MS Hassanabad                | Kund                  |         |
| 50. | Devsar   | MS Chandian                  | Kund                  |         |
| 51. | Devsar   | MS Nawpora                   | Kund                  |         |
| 52. | Devsar   | MS Gund Kelam                | Kelam                 |         |

| 53.               | Devsar  | GMS Zungalpora      | Zungalpora    |      |
|-------------------|---------|---------------------|---------------|------|
| <u>53.</u><br>54. | Devsar  | Ms Nigeenpora       | Kund          |      |
| 55.               | Devsar  | MS Hallen           | Lammar        |      |
|                   |         |                     |               |      |
| 56.               | Devsar  | MS Dardegund        | Akhal         |      |
| 57.               | Devsar  | MS Tankipora        | Kelam         |      |
| 58.               | Devsar  | MS Nowbugh          | Kund          |      |
| 59.               | Devsar  | PS Manigam          | Kelam         |      |
| 60.               | DH Pora | MS Yarikhah         | Yarikhah      |      |
| 61.               | DH Pora | HS Nandimarg        | Nandimarg     |      |
| 62.               | DH Pora | MS Zajimarg         | Zajimarg      |      |
| 63.               | DH Pora | MS Jogimarg         | Jogimarg      |      |
| 64.               | DH Pora | MS Dobdaban         | Dobdaban      |      |
| 65.               | DH Pora | MS Hallan           | Hallan        |      |
| 66.               | DH Pora | MS Aharbal          | Aharbal       | <br> |
| 67.               | DH Pora | MS Checki Wattoo    | Checki Wattoo |      |
| 68.               | DH Pora | MS GB Avil          | GB Avil       |      |
| 69.               | DH Pora | PS Jabbad Avil      | Jabbad        |      |
| 70.               | DH Pora | MS Avil             | Avil          |      |
| 71.               | DH Pora | HS Tangmarg         | Tangmarg      |      |
| 72.               | DH Pora | MS Adapora Khull    | Adapora       |      |
| 73.               | DH Pora | MS Ahmadabad        | Ahmadabad     |      |
| 74.               | DH Pora | MS Ringeth          | Ringeth       |      |
| 75.               | DH Pora | MS Batapora Chimmer | Chimmer       |      |
| 76.               | DH Pora | MS Gulzarabad       | Gulzarabad    |      |
| 77.               | DH Pora | MS DH Pora          | DH Pora       |      |
| 78.               | DH Pora | HSS DH Pora         | DH Pora       |      |
| 79.               | DH Pora | HSS Manzgam         | Manzgam       |      |
| 80.               | DH Pora | HS CR Pora          | CR Pora       |      |
| 81.               | DH Pora | HSS KB Pora         | KB Pora       |      |
| 82.               | DH Pora | MS CS Rather        | CS Rather     |      |
| 83.               | Kulgam  | PS Ashmuji          | Ashmuji       |      |
| 84.               | Kulgam  | MS Mirpora Ashmuji  | Ashmuji       |      |
| 85.               | Kulgam  | HSS Ashmuji         | Ashmuji       |      |
| 86.               | Kulgam  | MS Ashmuji          | Ashmuji       |      |
| 87.               | Kulgam  | MS Kantchowa        | Kantchowa     |      |
| 88.               | Kulgam  | PS Ganie Mohalla    | Kantchowa     |      |
|                   |         | Kanctchowa          |               |      |
| 89.               | Kulgam  | MS Bemdoora         | Bemdoora      |      |
| 90.               | Kulgam  | MS Brazloo          | Brazloo       |      |
| 91.               | Kulgam  | MS Amnoo            | Amnoo         |      |
| 92.               | Kulgam  | HS Pahloo           | Pahloo        |      |

| 93.  | Kulgam | MS Hanjipora Pahloo | Pahloo       |  |
|------|--------|---------------------|--------------|--|
| 94.  | Kulgam | MS Laisoo           | Laisoo       |  |
| 95.  | Kulgam | PS Pathribal Laisoo | Laisoo       |  |
| 96.  | Kulgam | GMS Gudder          | Gudder       |  |
| 97.  | Kulgam | GMS Chamgund        | Chamgund     |  |
| 98.  | Kulgam | PS Saidpora         | Chamgund     |  |
|      |        | Chamgund            |              |  |
| 99.  | Kulgam | MS Chatabal         | Chatabal     |  |
| 100. | Kulgam | GMS Bonagam Kulgam  | Kulgam       |  |
| 101. | Kulgam | GHSS Kulgam         | Kulgam       |  |
| 102. | Kulgam | BHSS Kulgam         | Kulgam       |  |
| 103. | Kulgam | MS Khandipora       | Khandipora   |  |
| 104. | HC Gam | BMS HC Gam          | HC Gam       |  |
| 105. | HC Gam | GMS HC Gam          | HC Gam       |  |
| 106. | HC Gam | GMS Mirhama         | Mirhama      |  |
| 107. | HC Gam | BMS Modergam        | Modergam     |  |
| 108. | HC Gam | BMS Adijan          | Adijan       |  |
| 109. | HC Gam | MS Largoo           | Largoo       |  |
| 110. | HC Gam | GMS Nehama          | Nehama       |  |
| 111. | HC Gam | GMS Arreh           | Arreh        |  |
| 112. | HC Gam | MS Khanpora Pariwan | Pariwan      |  |
| 113. | HC Gam | MS Ves Batapora     | Ves Batapora |  |
| 114. | HC Gam | MS Khandipora       | Khandipora   |  |
| 115. | HC Gam | MS Kakran           | Kakran       |  |

#### **HELIPAD SITES:**

The following spots are feasible for the safe landing of helicopters in case of exigency:

- 1. DPO Kulgam.
- 2. Govt. Degree College, D H Pora
- 3. Truck Terminal Chawalgam
- 4. DPL Kulgam

## **ACTIVATION OF DISTRICT EMERGENCY OPERATIONS CENTRE (DEOC):-**

The Emergency Operation Centre is operational in the Mini-Secretariat cum D C Office Kulgam manned by the Officials of Relief Section of D C Office under the Administrative control of Addl. Deputy Commissioner (CEO, DDMA) Kulgam. Moreover joint control room of police and civil administration has been established.

The people can approach the District Emergency Operation Centre (DEOC) on the below mentioned contact numbers during exigencies.

| Name                        | Contact Number      |
|-----------------------------|---------------------|
| (D.E.O.C) D C Office Kulgam | 01931-260500/260380 |
| Majid Ayoub                 | 7006562910          |
| Mohd Aslam Dar              | 7780912197          |

# **EMERGENCY OPERATION TASKFORCES**

The District Administration Kulgam has identified 16 expected Taskforces for key response operation functions that are described below. Each Taskforce is led by one organization and supported by other organizations. The composition of the Taskforces is given:

| S. | Taskforce                    | Operations                                                                                                                                   | Nodal Officer                                             | Supporting                                                                                                       | IRS Section/                    |
|----|------------------------------|----------------------------------------------------------------------------------------------------------------------------------------------|-----------------------------------------------------------|------------------------------------------------------------------------------------------------------------------|---------------------------------|
| Ν  |                              |                                                                                                                                              |                                                           | Members/                                                                                                         | Unit                            |
| о. |                              |                                                                                                                                              |                                                           | Organizations                                                                                                    |                                 |
| 1. | Planning<br>&Coordination    | Coordinate<br>early<br>warning,<br>Response &<br>Recovery<br>Operations                                                                      | District<br>Collector/ DM                                 | Deputy Director<br>Planning,<br>Assistant Director<br>Planning,<br>Additional<br>Superintendent of<br>Police     | Planning                        |
| 2. | Administration &<br>Protocol | Support<br>Disaster<br>Operations<br>by efficiently<br>completing<br>the paper<br>work and<br>other<br>Administrativ<br>e tasks<br>needed to | Additional<br>District<br>Development<br>Commissione<br>r | Assistant<br>Commissioner<br>Development,<br>Accounts Officer<br>DRDA, Additional<br>Superintendent of<br>Police | Finance &<br>Administratio<br>n |

| 0  |                                                 | ensure<br>effective and<br>timely relief<br>assistance                                                                     | A 1 1111 1                               |                                                                                                                     | 0 1         |
|----|-------------------------------------------------|----------------------------------------------------------------------------------------------------------------------------|------------------------------------------|---------------------------------------------------------------------------------------------------------------------|-------------|
| 3. | Warning                                         | Collection<br>and<br>dissemination<br>of warnings<br>of potential<br>disasters                                             | Additional<br>Deputy<br>Commissione<br>r | District<br>Information<br>Officer, Executive<br>Engineer<br>Irrigation & Flood<br>Control, Police<br>Control Room. | Operations  |
| 4. | Law & Order                                     | Assure the<br>execution of<br>all laws and<br>maintenance<br>of order in the<br>area affected<br>by the<br>incident        | Sr.<br>Superintende<br>nt of Police      | Assistant<br>Commissioner<br>Revenue (ADM),<br>Dy. SP SDRF                                                          | Law & Order |
| 5. | Search &<br>Rescue<br>(including<br>Evacuation) | Provide<br>human and<br>material<br>resources<br>needed to<br>support local<br>evacuation,<br>search and<br>rescue efforts | Dy. SP<br>SDRF                           | Deputy Director<br>Fire &<br>Emergency<br>Services, Deputy<br>Superintendent of<br>Police (DAR)                     | Operations  |
| 6. | Public Works                                    | Provide the<br>personnel<br>and<br>resources<br>needed to<br>support local<br>efforts to                                   | Superintendi<br>ng Engineer<br>PW (R&B)  | Executive<br>Engineer,<br>Assistant<br>Executive<br>Engineer/ Jr.<br>Engineers<br>(concerned)                       | Operations  |

Ô×

|    |                             | reestablish<br>normally<br>operating<br>infrastructure                                                                                   |                                              |                                                                                                                                |            |
|----|-----------------------------|------------------------------------------------------------------------------------------------------------------------------------------|----------------------------------------------|--------------------------------------------------------------------------------------------------------------------------------|------------|
| 7. | Water Supply                | Assuretheprovisionofsufficientportablewaterforhumanandanimalconsumption(priority), andwaterforindustrialandagriculturalusesasappropriate | Executive<br>Engineer<br>PHE (Jal<br>Shakti) | Assistant<br>Executive<br>Engineer, PHE<br>Chief Medical<br>Officer,<br>Assistant<br>Engineer /Jr.<br>Engineers<br>(concerned) | Operations |
| 8. | Food and Relief<br>Supplies | Assure the<br>provision of<br>basic food<br>and other<br>relief needs<br>in the<br>affected<br>communities                               | Food, Civil<br>Supplies &<br>Consumer        | Concerned Tehsil<br>Supply Officers,<br>District Red<br>Cross Society                                                          | Logistics  |
| 9. | Power Supply                | Provide the resources to reestablish normal power supplies and systems in affected communities                                           | Executive<br>Engineer,<br>PDD                | Assistant<br>Executive<br>Engineer,<br>Assistant<br>Engineer /Jr.<br>Engineers<br>(concerned)                                  | Operations |

Ô×

| 10. | Public Health  | Provide       | Chief Medical | Community          | Operations |
|-----|----------------|---------------|---------------|--------------------|------------|
|     | and Sanitation | personnel     | Officer       | Health Officer,    |            |
|     |                | and           |               | Block Medical      |            |
|     |                | resources to  |               | Officers,          |            |
|     |                | address       |               | Executive          |            |
|     |                | pressing      |               | Officers of        |            |
|     |                | public health |               | Municipal          |            |
|     |                | problems and  |               | Committees         |            |
|     |                | re-establish  |               |                    |            |
|     |                | normal health |               |                    |            |
|     |                | care systems  |               |                    |            |
| 11. | Animal Health  | Provision of  | Chief Animal  | Sheep              | Operations |
|     | and Welfare    | health and    | Husbandry     | Husbandry          |            |
|     |                | other care to | Officer       | Officers,          |            |
|     |                | animals       |               | Veterinary         |            |
|     |                | affected by a |               | Assistant          |            |
|     |                | disaster      |               | Surgeons           |            |
|     |                |               |               | (concerned)        |            |
| 12. | Shelter        | Provide       | Executive     | Assistant          | Operations |
|     | Management     | materials and | Engineer,     | Executive          |            |
|     |                | supplies to   | R&B           | Engineer (R&B)     |            |
|     |                | ensure        |               | Assistant          |            |
|     |                | temporary     |               | Engineer /Jr.      |            |
|     |                | shelter for   |               | Engineers          |            |
|     |                | disaster-     |               | (concerned)/       |            |
|     |                | affected      |               | Block              |            |
|     |                | population    |               | Development        |            |
|     |                |               |               | Officers/ Chief    |            |
|     |                |               |               | Education Officer  |            |
| 13. | Logistics      | Provide Air,  | Additional    | Assistant          | Logistics  |
|     |                | water and     | Deputy        | Regional           |            |
|     |                | Land          | Commissione   | Transport Officer, |            |
|     |                | transport for | r             | MVD Inspectors,    |            |
|     |                | evacuation    |               |                    |            |
|     |                |               |               |                    |            |

Ô

|     |             | storage and     |             |                       |          |
|-----|-------------|-----------------|-------------|-----------------------|----------|
|     |             | delivery of     |             |                       |          |
|     |             | relief supplies |             |                       |          |
|     |             | in              |             |                       |          |
|     |             | coordination    |             |                       |          |
|     |             | with other      |             |                       |          |
|     |             | Taskforces      |             |                       |          |
|     |             | and             |             |                       |          |
|     |             | competent       |             |                       |          |
|     |             | authorities     |             |                       |          |
| 14. | Survey      | Collection      | Additional  | a) Infrastructure:    | Planning |
|     | (Damage     | and analysis    | District    | Assistant             |          |
|     | Assessment) | of data on the  | Development | Executive             |          |
|     |             | impact of       | Commissione | Engineer (R&B)        |          |
|     |             | disaster,       | r           | /Jr. Engineers        |          |
|     |             | develop         |             | R&B (concerned),      |          |
|     |             | estimates of    |             | Tehsildars            |          |
|     |             | resources       |             | b) Crops:-            |          |
|     |             | needed and      |             | Chief Agriculture     |          |
|     |             | relief plans,   |             | Officer, Chief        |          |
|     |             | and compiling   |             | Horticulture          |          |
|     |             | reports on the  |             | Officer,              |          |
|     |             | disaster as     |             | c) Forest:-           |          |
|     |             | required for    |             | Divisional Forest     |          |
|     |             | District and    |             | Officer, Range        |          |
|     |             | State           |             |                       |          |
|     |             | authorities     |             | d) Human/Anima        |          |
|     |             | and other       |             | ls:                   |          |
|     |             | parties as      |             | Chief Medical         |          |
|     |             | appropriate     |             | Officer, Chief        |          |
|     |             |                 |             | Animal<br>Husbandar   |          |
|     |             |                 |             | Husbandry             |          |
|     |             |                 |             | Officer,              |          |
|     |             |                 |             | District Sheep        |          |
|     |             |                 |             | Husbandry<br>Officer, |          |
|     |             |                 |             |                       | L        |

|     |               | 1             |             |                    |             |
|-----|---------------|---------------|-------------|--------------------|-------------|
|     |               |               |             | Veterinary         |             |
|     |               |               |             | Assistant          |             |
|     |               |               |             | Surgeons           |             |
| 15. | Communication | Coordinate    | Additional  | District           | Logistic    |
|     | S             | and assure    | District    | Information        |             |
|     |               | operation of  | Development | Officer, District  |             |
|     |               | all           | Commissione | Informatics        |             |
|     |               | communicatio  | r           | Officer, Dy. SP    |             |
|     |               | n systems     |             | Telecom, Officers  |             |
|     |               | (e.g.; Radio, |             | of Cellular        |             |
|     |               | TV,           |             | Companies          |             |
|     |               | Telephones,   |             | BSNL, Airtel, Jio, |             |
|     |               | Wireless)     |             | etc                |             |
|     |               | required to   |             |                    |             |
|     |               | support early |             |                    |             |
|     |               | warning or    |             |                    |             |
|     |               | post disaster |             |                    |             |
|     |               | operations    |             |                    |             |
| 16. | Media         | Provide       | District    | NGOs, Local        | Public      |
|     | (Public       | liaison with  | Information | Media              | Information |
|     | Information)  | and           | Officer     | Organizations,     |             |
|     |               | assistance to |             | Journalists        |             |
|     |               | print and     |             |                    |             |
|     |               | electronic    |             |                    |             |
|     |               | media on      |             |                    |             |
|     |               | early warning |             |                    |             |
|     |               | and post-     |             |                    |             |
|     |               | disaster      |             |                    |             |
|     |               | reporting     |             |                    |             |
|     |               | concerning    |             |                    |             |
|     |               | the disaster  |             |                    |             |

## **MEDICAL EMERGENCY**

The Rapid Health Response team is in position and all team members are well trained to handle the health emergency at all levels.

| Number of<br>ambulances<br>kept in ready<br>POSITION | LOCATION                    | NODAL OFFICER                                             | Name and Contact<br>Number         |
|------------------------------------------------------|-----------------------------|-----------------------------------------------------------|------------------------------------|
| 03                                                   | S D H<br>DH. Pora           | BMO, DH Pora                                              | Dr. Gulzar Ahmad<br>(9797019686)   |
| 01                                                   | PHC Frisal                  | BMO, Qaimoh                                               | Ab.Gani<br>(7889307640)            |
| 04                                                   | District Hospital<br>Kulgam | Medical<br>Superintendent,<br>District Hospital<br>Kulgam | Dr. Muzaffar Ahmad<br>(7006494905) |
| 02                                                   | S D H Yaripora              | BMO, Yaripora                                             | Dr. Nighat Nasreen<br>(7006063913) |
| 02                                                   | PHC Devsar                  | BMO, Qazigund                                             | Dr.Zahoor Ahmad<br>(7006760992)    |
| 01                                                   | PHC Pahloo                  | BMO, Kulgam                                               | A R Shaw<br>(9906685127)           |
| 03                                                   | PHC Qaimoh                  | BMO, Qaimoh                                               | Ab.Gani<br>(7889307640)            |

## **CAPACITY BUILDING**

## TRAINING OF VOLUNTEERS

100 Village Community Volunteers have been identified by the concerned Tehsildar for training under Aapda Mitra Scheme in the year 2021. Moreover, 185 volunteers of Education Department, 100 SDRF Volunteers, 20 Red Cross, 45 Health Department have been identified. The list of the same has been received by this office. The training will be provided in consultation with Disaster Management, Relief, and Rehabilitation& Reconstruction Department. List of Volunteers has been incorporated in the Resource Inventory of the District.

Moreover, the construction work at vulnerable spots on Veshow Nallah and its Tributaries/Branches taken up by Flood Control Sub-division Kulgam are as under:

LIST OF VULNERABLE SPOTS ON VESHOW NALLAH AND ITS TRIBUTRIES/BRANCHES

| A. VES | SHOW NALLAH                |             |          |                          |
|--------|----------------------------|-------------|----------|--------------------------|
| S.No.  | Name of Work               | Estimated   | Priority | Remarks                  |
|        |                            | Cost (Lacs) |          |                          |
| 1      | Construction of FP work    | 20.50       |          |                          |
|        | on R/S of Veshow nallah    |             |          |                          |
|        | at village Check Vatoo     |             |          |                          |
| 2      | Construction of FP work    | 30          |          |                          |
|        | on R/S of Veshow nallah    |             |          |                          |
|        | D/S Reshnagri bridge       |             |          |                          |
| 3      | Construction of FP work    | 14.5        |          |                          |
|        | on R/S of Veshow nallah    |             |          |                          |
|        | at village Bathipora       |             |          |                          |
| 4      | Construction of FP work    | 40          | P1       |                          |
|        | on R/S of Veshow nallah    |             |          |                          |
|        | at village Laisoo spot Ist |             |          |                          |
| 5      | Construction of FP work    | 40          | P1       |                          |
|        | on R/S of Veshow nallah    |             |          |                          |
|        | at village Laisoo spot 2nd |             |          |                          |
| 6      | Construction of FP work    | 25.5        |          | Submitted under DPR      |
|        | on R/S of Veshow nallah    |             |          | Cleaning/Beautificatio   |
|        | at village Gudar           |             |          | n of Kulgam Town         |
|        |                            |             |          | (H'able Lt. G            |
|        |                            |             |          | Directions)              |
| 7      | Construction of FP work    | -           | P1       | DPR Submitted as per     |
|        | on R/S of Veshow nallah    |             |          | directions of H'able Lt. |
|        | at village Ashthal         |             |          | G Directions             |
| 8      | Construction of FP work    | 30          | P1       | Submitted under DPR      |
|        | on R/S of Veshow nallah    |             |          | Cleaning/Beautificatio   |
|        | at village Arigatnoo       |             |          | n of Kulgam Town         |
|        |                            |             |          | (H'able Lt. G            |
|        |                            |             |          | )<br>Directions)         |
| 9      | Construction of FP work    | 25.5        |          |                          |
|        | on R/S of Veshow nallah    |             |          |                          |
|        | U/S Pahloo bridge          |             |          |                          |

| 10 Construction of FP work<br>on R/S of Veshow nallah                                                  |      |    |  |
|--------------------------------------------------------------------------------------------------------|------|----|--|
| at Dabloo Cxerbag D/S<br>Zanglpora village                                                             |      |    |  |
| 11 Construction of FP work<br>on R/S of Veshow nallah<br>D/S Ashmuji bridge At<br>village Kelamgund    |      |    |  |
| 12 Construction of FP work<br>on R/S of Veshow nallah<br>near Tratkoul at village<br>Gund              |      |    |  |
| 13 Construction of FP work<br>on R/S of Veshow nallah<br>at village Tankipora                          | 18.5 | P1 |  |
| 14 Construction of FP work<br>on R/S of Veshow nallah<br>at village Nowpora near<br>Transmission tower |      |    |  |
| 15 Construction of FP work<br>on R/S of Veshow nallah<br>at village Banjarpora<br>Nowpora              |      |    |  |
| 16 Construction of FP work<br>on R/S of Veshow nallah<br>U/S Lassipora near<br>cofluence point         |      | P1 |  |
| 17 Construction of FP work<br>on R/S of Veshow nallah<br>at village Sekloo                             | 8.5  | P1 |  |
| 18 Construction of FP work<br>on L/S of Veshow nallah<br>at village Largoo                             |      |    |  |
| 19 Construction of FP work<br>on L/S of Veshow nallah                                                  | 12.5 |    |  |

Ô

|    | at village Adijan                                                                      |      |    |                                                                                                   |
|----|----------------------------------------------------------------------------------------|------|----|---------------------------------------------------------------------------------------------------|
| 20 | Construction of FP work<br>on L/S of Veshow nallah<br>at village Mirhama               | 8    |    |                                                                                                   |
| 21 | Construction of FP work<br>on L/S of Veshow nallah<br>at village Nursingpora           | 7    |    |                                                                                                   |
| 22 | Construction of FP work<br>on L/S of Veshow nallah<br>at village Chehlan U/S<br>Bridge | 10   | P1 |                                                                                                   |
| 23 | Construction of FP work<br>on L/S of Veshow nallah<br>at village Panipora              | 40   | P1 | Submitted under DPR<br>Cleaning/Beautificatio<br>n of Kulgam Town<br>(H'able Lt. G<br>Directions) |
| 24 | Construction of FP work<br>on L/S of Veshow nallah<br>at village Shalipath<br>Kulgam   | 12.5 |    |                                                                                                   |
| 25 | Construction of FP work<br>on L/S of Veshow nallah<br>at village Shalibanjar<br>Kulgam | 10.3 | P1 |                                                                                                   |
| 26 | Construction of FP work<br>on L/S of Veshow nallah<br>at village Kulgam D/S<br>bridge  | 7.5  |    |                                                                                                   |
| 27 | Construction of FP work<br>on L/S of Veshow nallah<br>at village Checkpora             | 14.4 | P1 |                                                                                                   |
| 28 | Construction of FP work<br>on L/S of Veshow nallah<br>at village kanchwoo              | 12.5 |    |                                                                                                   |

Ô×

| 29      | Construction of FP work<br>on L/S of Veshow nallah<br>at village Ashmuji            | 15.6                     | P1       |                                                                                                                 |
|---------|-------------------------------------------------------------------------------------|--------------------------|----------|-----------------------------------------------------------------------------------------------------------------|
| 30      | Construction of FP work<br>on L/S of Veshow nallah<br>at village Naidpora<br>Cheder | 13.5                     |          |                                                                                                                 |
| 31      | Construction of FP work<br>on L/S of Veshow nallah<br>U/S Khudwani bridge           | 20.5                     | P1       | Submitted under DPR<br>Low Lying spots of<br>Disst. Kgm on L/S OF<br>Veshow nallah (H'able<br>Lt. G Directions) |
| 32      | Construction of FP work<br>on L/S of Veshow nallah<br>at village Redwani payen      | 60                       |          | Submitted under DPR<br>Low Lying spots of<br>Disst. Kgm on L/S OF<br>Veshow nallah (H'able<br>Lt. G Directions) |
| 33      | Construction of FP work<br>on L/S of Veshow nallah<br>near GMS Redwani<br>payen     | 12.5                     | P1       |                                                                                                                 |
| 34      | Construction of FP work<br>on L/S of Veshow nallah<br>at village Bat Tachloo        | 19.5                     | P1       |                                                                                                                 |
| 35      | Construction of FP work<br>on L/S of Veshow nallah<br>at village Wanpora            | 20.7                     |          |                                                                                                                 |
| B. Trib | Total<br>utaries /Branches of Veshow                                                | 651.75<br>v Nallah.      |          |                                                                                                                 |
|         |                                                                                     |                          |          |                                                                                                                 |
| S.No.   | Name of Work                                                                        | Estimated<br>Cost (Lacs) | Priority | Remarks                                                                                                         |
| 1       | Construction of FP work<br>on Kandai Nallah at                                      | 14.5                     |          |                                                                                                                 |

|    | village Kutmarg/                      |      |    |  |
|----|---------------------------------------|------|----|--|
|    | Gulzarabad                            |      |    |  |
| 2  | Construction of FP work               | 18   |    |  |
|    | on Kandai Nallah at                   |      |    |  |
|    | village Chimmer                       |      |    |  |
| 3  | Construction of FP work               | 15   |    |  |
|    | on Kandai Nallah at                   |      |    |  |
|    | village Lagawpora D/S<br>Bridge       |      |    |  |
| 4  | Construction of FP work               | 25   | P1 |  |
| -  | on Kandai Nallah at                   | 20   |    |  |
|    | village D.K Marg                      |      |    |  |
| 5  | Construction of FP work               | 25.5 | P1 |  |
|    | on Kandai Nallah at                   |      |    |  |
|    | village Adpora                        |      |    |  |
| 6  | Construction of FP work               | 20   | P1 |  |
|    | on Kandai Nallah at                   |      |    |  |
|    | village Reshipora                     |      |    |  |
| 7  | Construction of FP work               | 15   |    |  |
|    | on Kandai Nallah at village Ahmadabad |      |    |  |
| 8  | Construction of FP work               | 10   |    |  |
| Ŭ  | on Kandai Nallah at                   | 10   |    |  |
|    | village Dainipora                     |      |    |  |
| 9  | Construction of FP work               | 24.5 | P1 |  |
|    | on Kandai Nallah at                   |      |    |  |
|    | village Kouserbal D/S                 |      |    |  |
|    | Ahmadabad bridge                      |      |    |  |
| 10 | Construction of FP work               | 25   | P1 |  |
|    | on Kandai Nallah at                   |      |    |  |
|    | village D.H. Pora                     |      |    |  |
| 11 | Construction of FP work               | 20   |    |  |
|    | on Bushi Nallah at village            |      |    |  |
|    | D.K Marg                              |      |    |  |

|    | on Bushi Nallah at village                                                                 |      |    |                                                                                   |
|----|--------------------------------------------------------------------------------------------|------|----|-----------------------------------------------------------------------------------|
|    | Dragdan                                                                                    |      |    |                                                                                   |
| 13 | Construction of FP work<br>on Zumasthal Nallah at<br>spots                                 | 15   |    |                                                                                   |
| 14 | Construction of FP work<br>on H.M Guri Nallah at<br>spots                                  | 15   |    |                                                                                   |
| 15 | Construction of FP work<br>on Sonman Nallah near<br>GGHS yaripora                          | 12.5 |    |                                                                                   |
| 16 | Construction of FP work<br>on Sonman Nallah at<br>village Hum by way of<br>closing of cuts | 10.5 | P1 |                                                                                   |
| 17 | Construction of FP work<br>on Sonman Nallah at<br>village Hum                              | 20.5 | P1 |                                                                                   |
| 18 | Construction of FP work<br>on Sonman Nallah at<br>village Tengjan                          | 25   | P1 |                                                                                   |
| 19 | Construction of FP work<br>on Sonman Nallah at<br>village Tengjan near<br>GMS Tengjan      | 12.5 |    |                                                                                   |
| 20 | Construction of FP work<br>on Sonman Nallah U/S<br>Kujar Bridge                            | 12.5 | P1 |                                                                                   |
| 21 | Construction of FP work<br>on Trout Nallah at village<br>Chawalgam at spots                | 20.5 | P1 |                                                                                   |
| 22 | Construction of FP work<br>on Trout Nallah near<br>Eidgah Kulgam                           | 10.5 |    | Submitted under DPR<br>Cleaning/Beautification<br>of Kulgam Town<br>(H'able Lt. G |

Ô×

|    |                                                                          |       | Directions) |
|----|--------------------------------------------------------------------------|-------|-------------|
| 23 | Construction of FP work<br>on Trout Nallah near<br>Ziyarat Shareef Amnoo | 20    |             |
| 24 | Construction of FP work<br>on Seaskon Nallah at<br>village Hum at spots  | 25.5  |             |
|    | Total                                                                    | 427.5 |             |

## AWARENESS PROGRAMMES/MOCK EXERCISES

Mock exercises on Disaster Management and Mitigation are being conducted from time to time in various institutions/locations across the District through SDRF Component Kulgam and NGOs.

Moreover, Chief Education Officer Kulgam has been directed to conduct awareness programmes about the disaster preparedness in all the schools of the District.

## WARNING/ ADVISORY

The District Emergency Operation Centre (DEOC) operates as a nerve for dissemination of weather/flood advisory. A well knit communication plan is in place for conveying weather updates through Tehsildar to the field functionaries in which Heads of Auqaf Committees are also involved. Apart from this Govt. and Private Media is roped in for issuing weather warnings to the people. The district website is also used for intimating public about weather advisories.

## **RESPONSE MEASURES**

The aim of disaster response measures need to be aimed at rescuing those who are affected or likely to be affected by hazards. This involves minimizing the impact of injuries, loss of life and damage to property and the environment.

Activation of District Emergency Operations Centre (EOC)

Disaster response measures include those that are aimed at limiting casualties, alleviating hardship and suffering, restoring essential life support and community systems, avoiding further damage and losses, and providing the foundations for subsequent recovery.

When a disaster strikes, every minute counts for saving lives. Immediate, coordinated and pre-planned response is essential. With a capacity to deal with several simultaneous emergencies in different time zones, around-the-clock, the EOC/ERC is a coordination hub facilitating a coherent response during emergencies helping to cut unnecessary and expensive duplication of efforts.

It collects and analyses real-time information on disasters, monitors hazards, prepares plans for the deployment of experts, teams and equipment in the District, and works with the State to map available assets and coordinate the disaster response efforts. Better planning and the preparation of a set of typical disaster scenarios will further enhance the EOCs/ERCs capacity for rapid response.

Following measures should be taken during the Disasters:-

1. Incident Support - The provision of resources and/or strategic guidance, authorizations, and specific decision-making support. This support may be provided to an Emergency Response Taskforces at a site or in limited circumstances, to another EOC.

2. Essential Services and Continuity of Operations - Ensuring that essential services are maintained, including where possible, in the areas impacted by the emergency.

Under specific circumstances, the ECG may also exercise the following functions:

3. Area Command - The provision of incident management and oversight to multiple incidents.

4. Incident Command - The direct management of an incident response.

During disasters, DEOC/ERC shall be activated. Emergency Operation Taskforces shall be deployed to the disaster site/sites. All the taskforce leaders shall take position in the District EOC in order to enable one-point coordination and efficient decision making.

## Activation of Emergency Operation Taskforces

The Incident Response System in the District is activated on warning or occurrence of a disaster. Taskforces are activated according to pre-determined SOPs and as appropriate for the nature of the hazard or disaster.

Activation can be:

In anticipation of a District Level Disaster, or

Occur in response to a specific event or problem in the District.

On activation, coordination of warning and response efforts will operate from the District Control Room (DEOC).

## Search and Rescue

The District Collector, in conjunction with local authorities will be responsible for the search & rescue operations in an affected region. In doing so, the Collector will be guided by relevant disaster management plans and will be supported by Government Departments and local authorities.

#### <u>Shelter Management</u>

Disaster situations typically result in an immediate need for shelter and protection against an incidence of any disaster. The concerned Government Departments and local authorities would provide temporary shelter, health and sanitation services to rescued victims in order to prevent an outbreak of diseases. All the Disaster Management Centers in the District shall be used as shelter sheds in case of exigencies. The concerned authorities shall make all the necessary arrangements for providing shelters to common masses and prepare a database of the sufferers with full particulars.

## **DETAILS OF SHELTER HOMES**

<u>Tehsil Kulgam</u>: Govt. Degree College, Kulgam, Govt. HSS Girls, Govt. ITI Chowalgam. <u>Tehsil DH Pora:</u> Govt. Degree College DH Pora, Govt. HSS DH Pora, Govt. HSS Manzgam.

<u>Tehsil Devsar</u>: Govt. HSS Devsar, Govt. High School Chowgam, Govt. Degree College Kilem.

Tehsil Pahloo: BDO Office Pahloo, Govt. High School Pahloo.

Tehsil Yaripora: Govt. HSS Boys Yaripora.

Tehsil Frisal: Govt. HSS Frisal.

Tehsil Qaimoh: Govt. High School Chadder.

have been identified as shelter homes in case of exigencies. Further, the heads of above mentioned Colleges/Hr. Secondary's/ High Schools shall act as Nodal Officers for overall arrangements/facilities like Bathroom, Latrine, Drinking water, Relief items, Blankets etc. Besides 108 Govt. school buildings have been nominated as rescue centres.

#### **Communication**

The District Administration and local authorities would communicate to the larger community the impact of the disaster and specific activities that are required to be undertaken to minimize the impact. Some of these activities could include precise communication of the impact of disaster and relief measures being taken and generate goodwill among community and other stakeholders. It would also aim at preventing panic reactions, while providing relevant information and handling welfare enquiries. The communication channel will also act as a feedback mechanism on relief measures and urgent needs of various agencies involved in emergency relief measures and relief.

#### Preliminary Damage Assessment

Once a disaster strikes, the Government Departments and the local authorities shall carry out a preliminary 'need and loss assessment' and the District Administration shall mobilize resources accordingly. The members of the rapid impact assessment will be officials drawn from various line departments facilitated by the Tehsildar of the affected Tehsils. The rapid impact assessment report will be detrimental to take decisions on the required rescue and relief operations. The preliminary report should be made available within 24 hours of the calamity.

#### **RECOVERY MEASURES**

Recovery is defined as decisions and actions taken after a disaster with a view to restore or improves life and assets of the stricken community, while encouraging and facilitating necessary adjustments to reduce disaster risk. Recovery and Reconstruction (R&R) or comprehensive rehabilitation is the last step in the cycle of disaster management. In addition, this is the phase of new cycle, where the opportunity to reconstruction and rehabilitation should be utilized for building a better, safer and resilient society.

Strategies for restoring physical infrastructure and lifeline services may be:

## Build Back Better:

This ensures greater resilience, preparedness; and minimum loss in an event of future disaster.

## Participatory Planning:

Infrastructure improvement measures need to be balanced with, or at least be in line with, the social and cultural needs and preferences of beneficiaries.

## **Coordination:**

A plan of recovery will help better coordination between various development agencies. Damage Assessment and Need Assessment shall be the basis of recovery planning, various sectors for recovery process may be: Essential Services: Essential Commodities (eatables), Health, Water, Sanitation Power, Communication & Transport.

Infrastructural: Housing, Public Buildings and Roads

Livelihood: Employment, Agriculture, Cottage Industry, Shops and Establishments.

Basic services such as power, water supply, sanitation, etc. should be restored in shortest possible time. Alternate arrangement of water supply, temporary sanitation facilities can be sought with the help of special agencies. Special arrangements for provision of essential services should be ensured. It can include creating temporary infrastructure for storage and distribution of water supply, running tankers, power supply and sanitation facilities.

#### Sector-wise Damage Assessment Formats

After an event of disaster, every intending Department shall communicate the damageloss assessment to the district authorities through proper channel.

## LONG TERM RECOVERY PROGRAMME

Disaster recovery typically occurs in phases, with initial efforts dedicated to helping those affected and has immediate needs for housing, food and water. As homes and businesses are repaired, people return to work and communities continue with cleanup and rebuilding efforts. Many government agencies, voluntary organizations, and the private sector cooperate to provide assistance and support.

Some individuals, families and communities that are especially hard hit by a disaster may need more time and specialized assistance to recover, and a more formalized structure to support them. Specialized assistance may be needed to address unique needs that are not satisfied by routine disaster assistance programs. It may also be required for very complex restoration or rebuilding challenges. Community recovery addresses these ongoing needs by taking a holistic, long-term view of critical recovery needs, and coordinating the mobilization of resources at the community levels.

Oftentimes, committees, Taskforces or other means of collaboration formed with the goals of developing specific plans for community recovery, identifying and addressing unmet or specialized needs of individuals and families, locating funding sources, and providing coordination of the many sources of help that may be available to assist. Some collaboration focuses on the community level and relies on the expertise of community planning and economic development professionals. Other collaborations focus on individual and family recovery and are coordinated by social service and volunteer groups. All such efforts help to lay the groundwork for wise decisions about the appropriate use of resources and rebuilding efforts.

Under the National Response Framework, Emergency Support Function (ESF) Community Recovery coordinates the resources of federal departments and agencies to support the long-term recovery of States and communities, and to reduce or eliminate risk from future incidents. While consideration of long-term recovery, is imbedded in the routine administration of the disaster assistance and mitigation programs, some incidents, due to the severity of the impacts and the complexity of the recovery, will require considerable inter-agency coordination and technical support. ESF efforts are driven by the authorities, focusing on permanent restoration of infrastructure, housing and the local economy.

#### Matrix form of Short term and long-term recovery programme.

Disaster recovery has three distinct but interrelated meanings. First, it is a goal that involves the restoration of normal community activities that were disrupted by disaster impacts – in most people's minds, exactly as they were before the disaster struck. Second, it is a phase in the emergency management cycle that begins with stabilization of the disaster conditions (the end of the emergency response phase) and ends when the community has returned to its normal routines. Third, it is a process by which the community achieves the goal of normal life.

## **REQUIREMENT OF FUNDS**

For effective response and coordination of DDMA, funds shall be placed at the disposal of the Deputy Commissioner for following purposes:-

| S. No. | Item                                        |
|--------|---------------------------------------------|
| 01.    | Establishment of Emergency Operation Centre |
| 02.    | Early Warning System                        |
| 03.    | Establishment of Training Centre            |
| 04.    | Strengthening of DDMA                       |